




What is the name of the zone for each color?




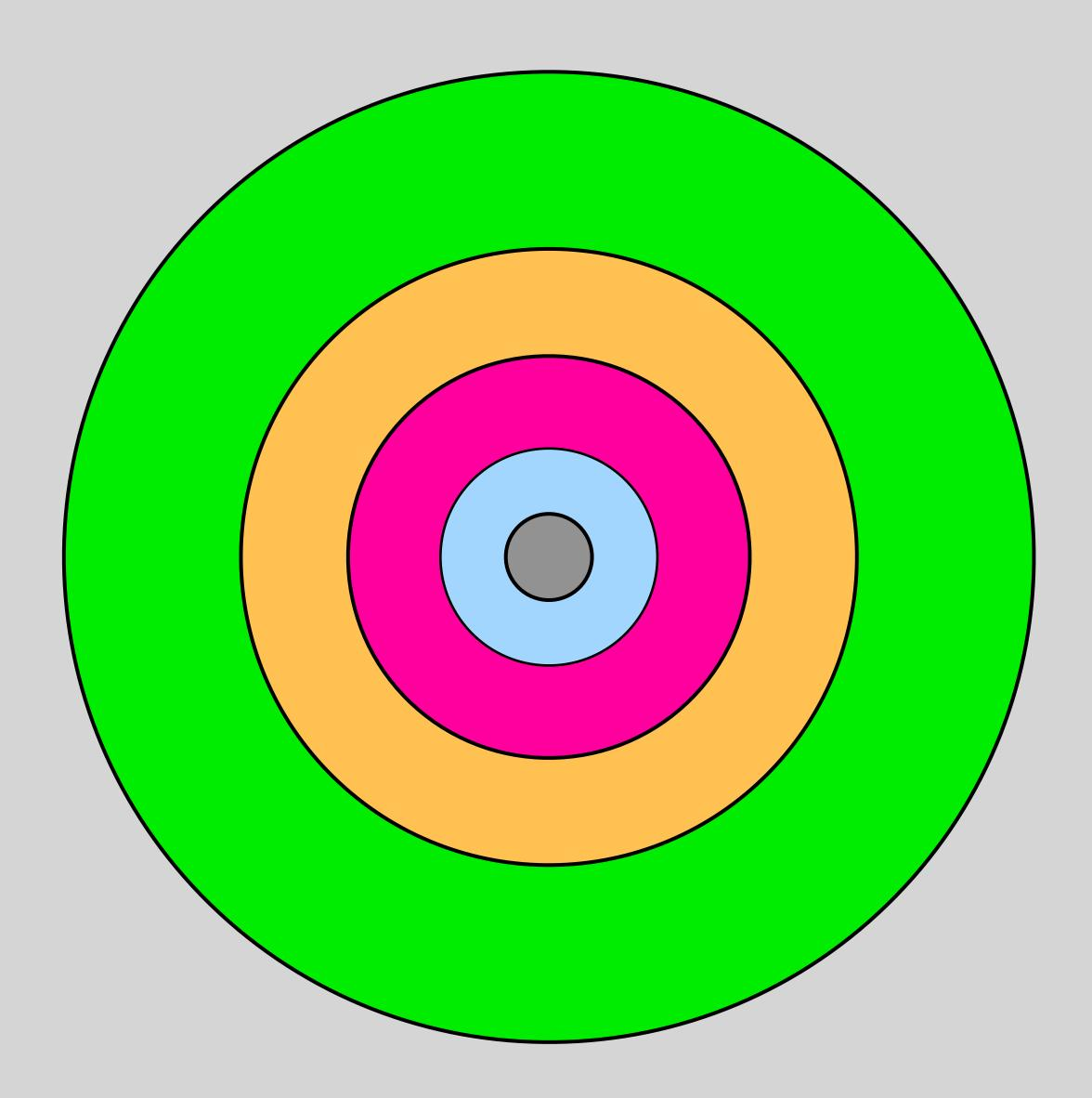
What is the name of the zone for each color?







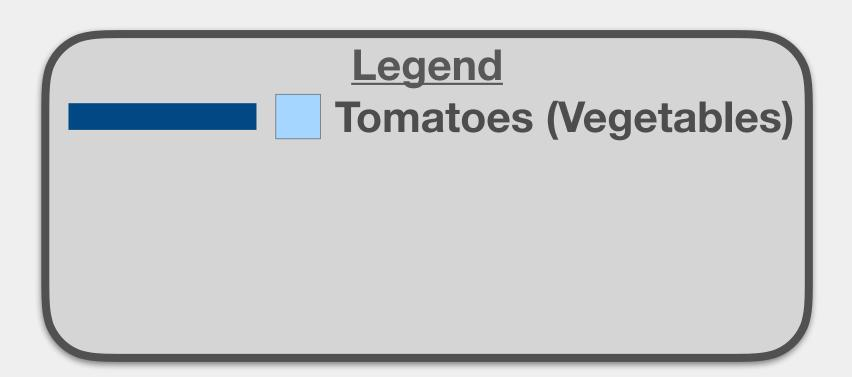





What is the name of the zone for each color?

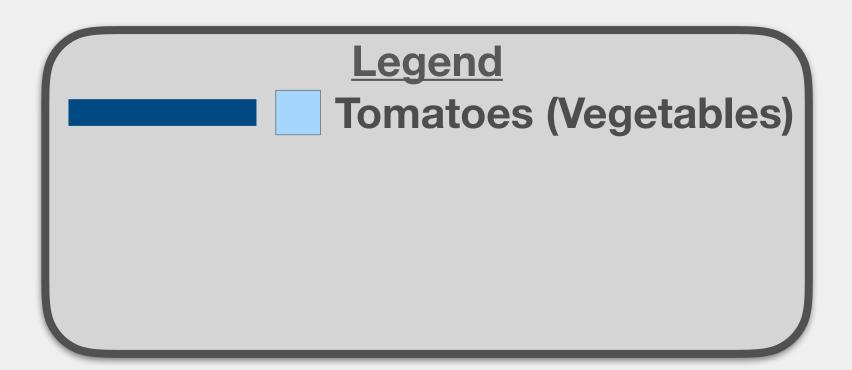
- Market (City)
- Vegetables (Horticulture)
- Forests (Fuel and Building)
- **Grains (Wheat)**
- Livestock (Cattle Ranching)


Where are tomatoes grown?



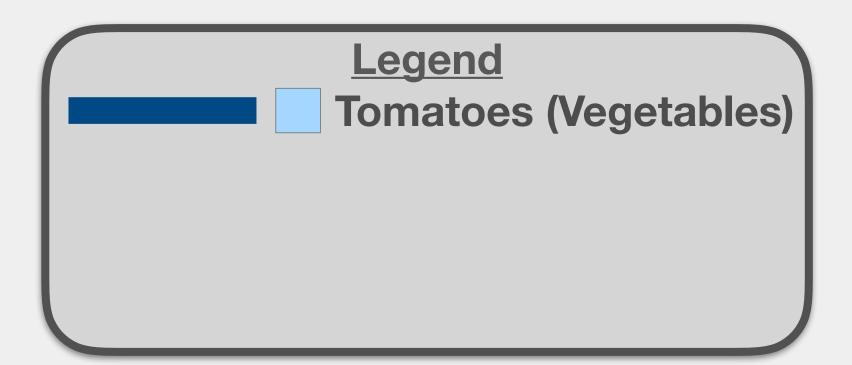


Where are tomatoes grown?



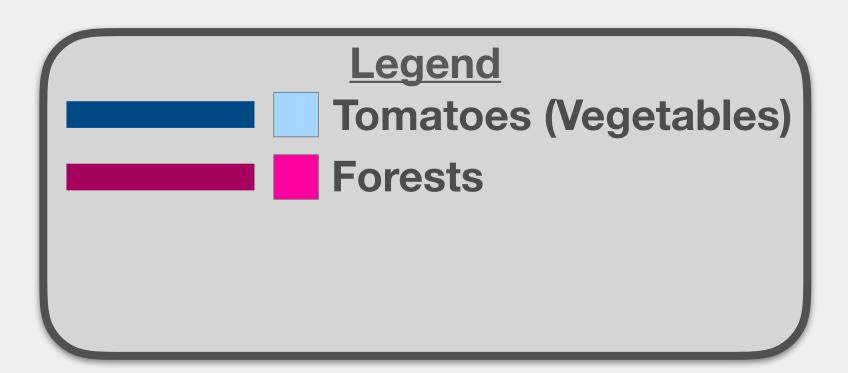


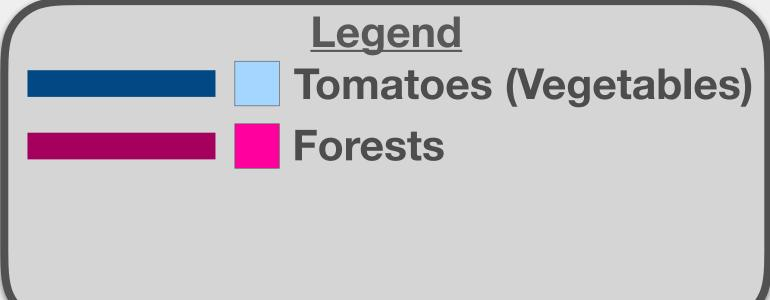
Where are tomatoes grown?





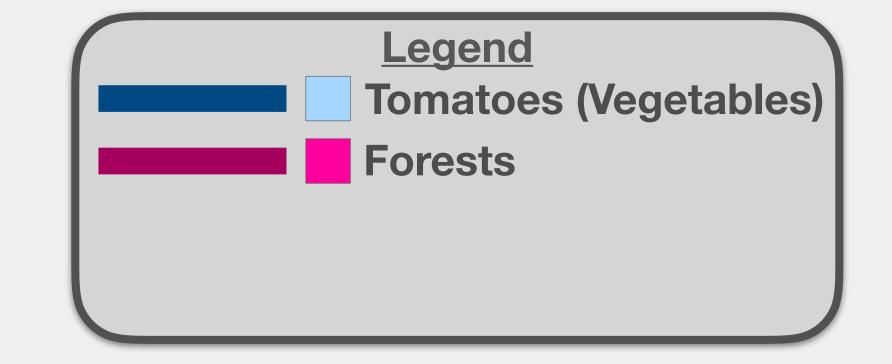
Where are there forests?




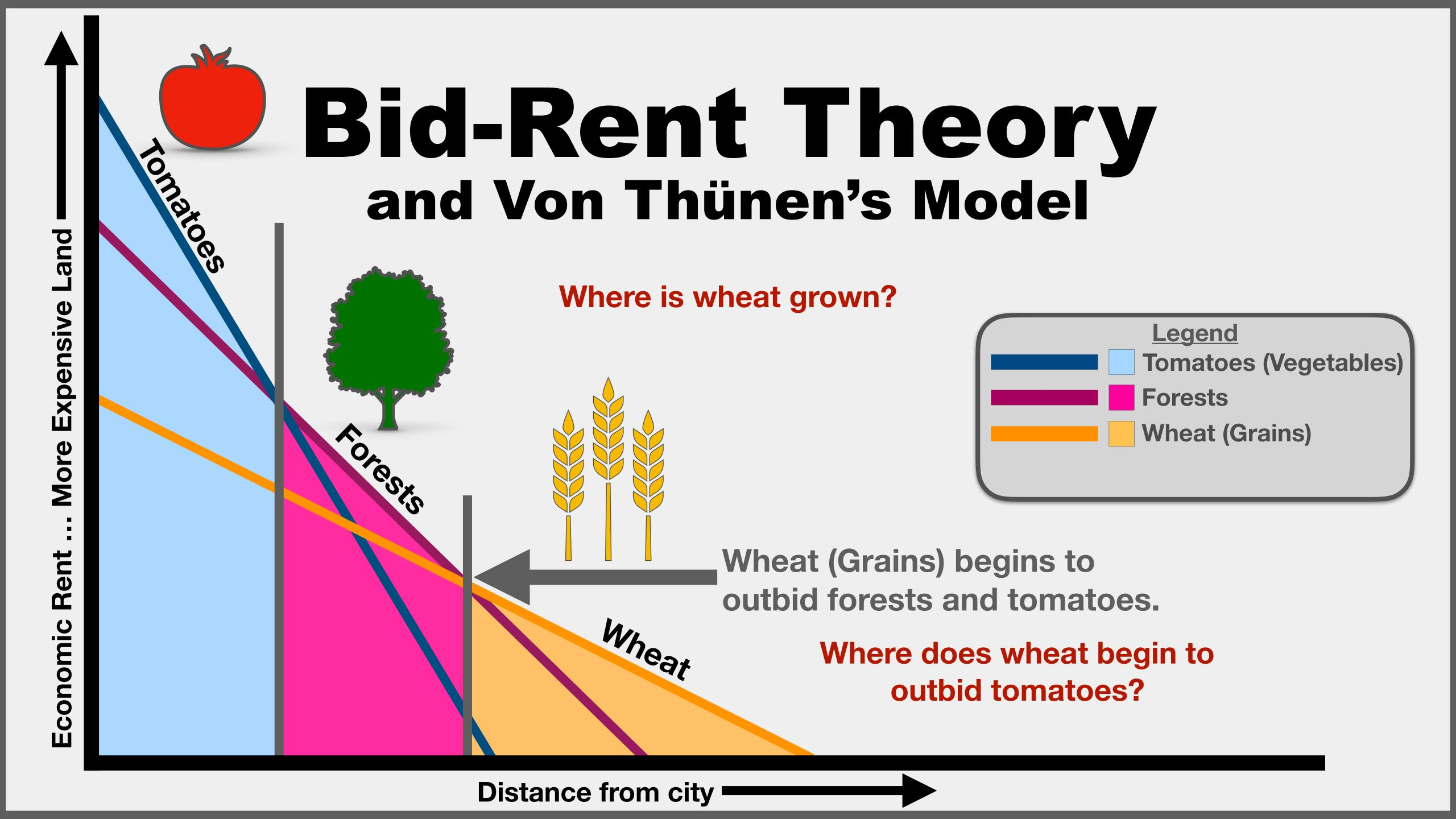


Where are there forests?

Forests begins to outbid tomatoes.









Where is wheat grown?

Legend
Tomatoes (Vegetables)
Forests
Wheat (Grains)

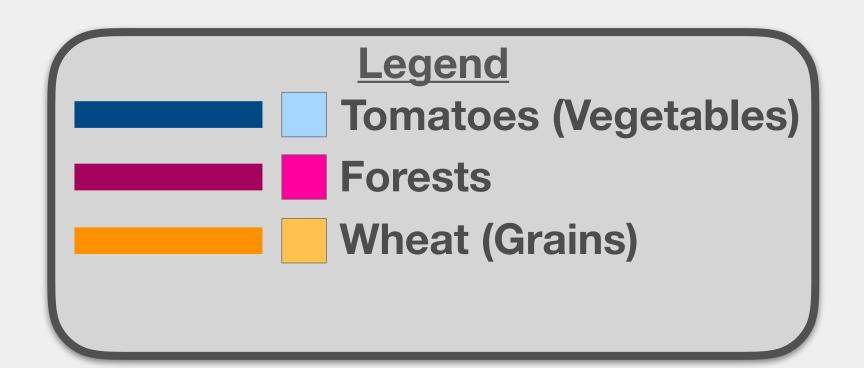
Wheat begins to outbid tomatoes but NOT forests.

Wheat (Grains) begins to outbid forests and tomatoes.

Where does wheat begin to outbid tomatoes?



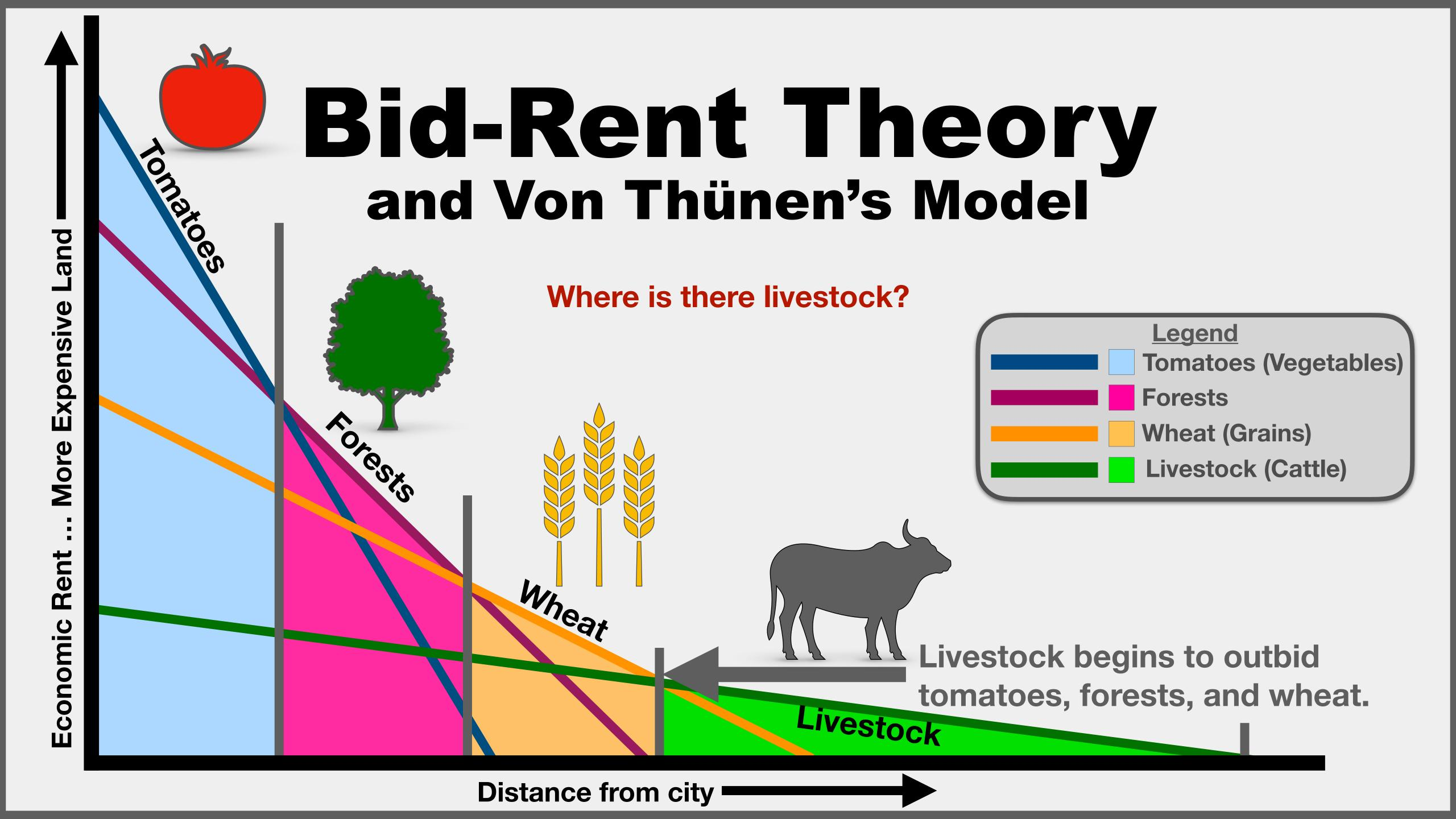
Where is wheat grown?

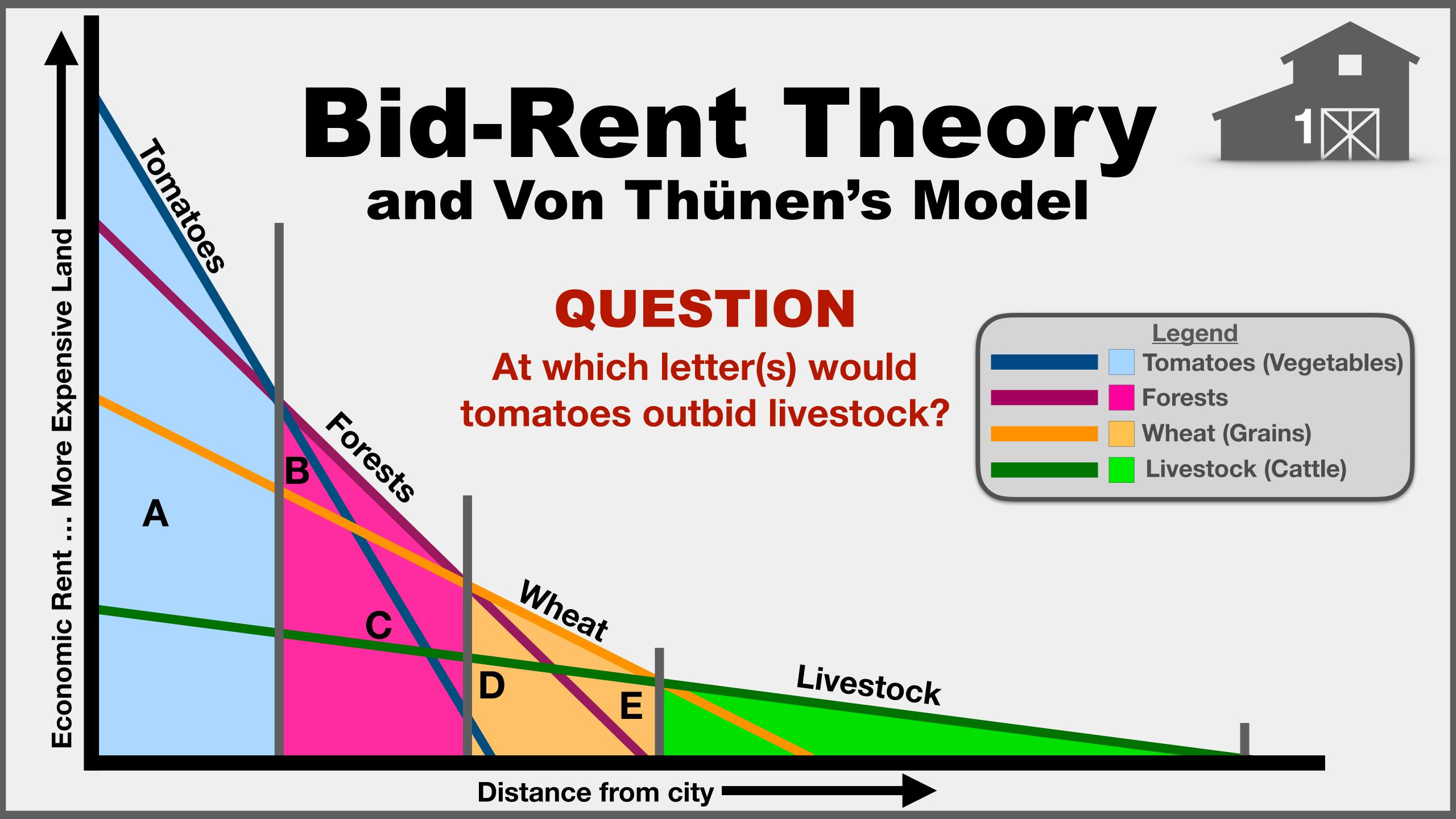


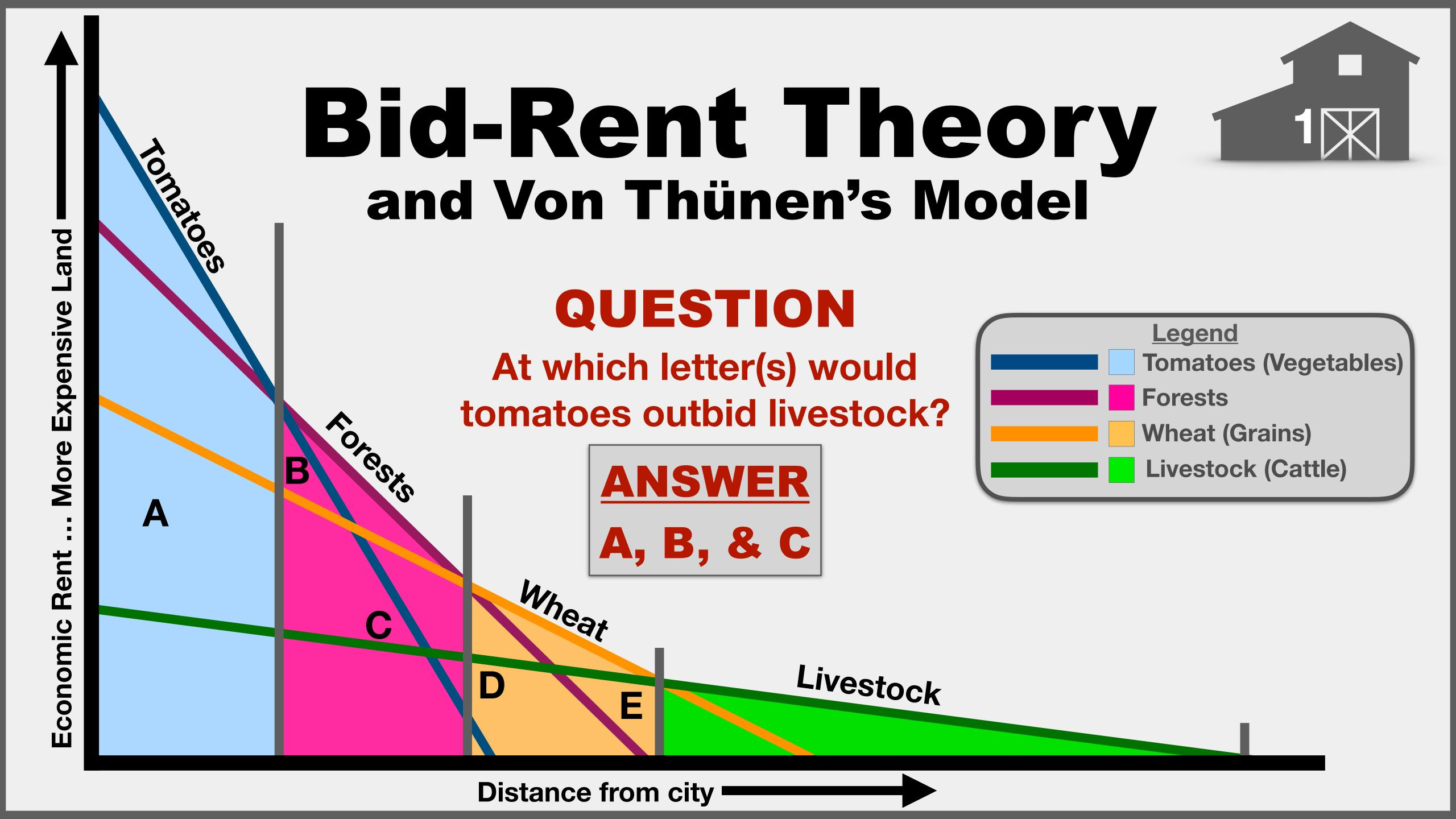
Wheat begins to outbid tomatoes but NOT forests.

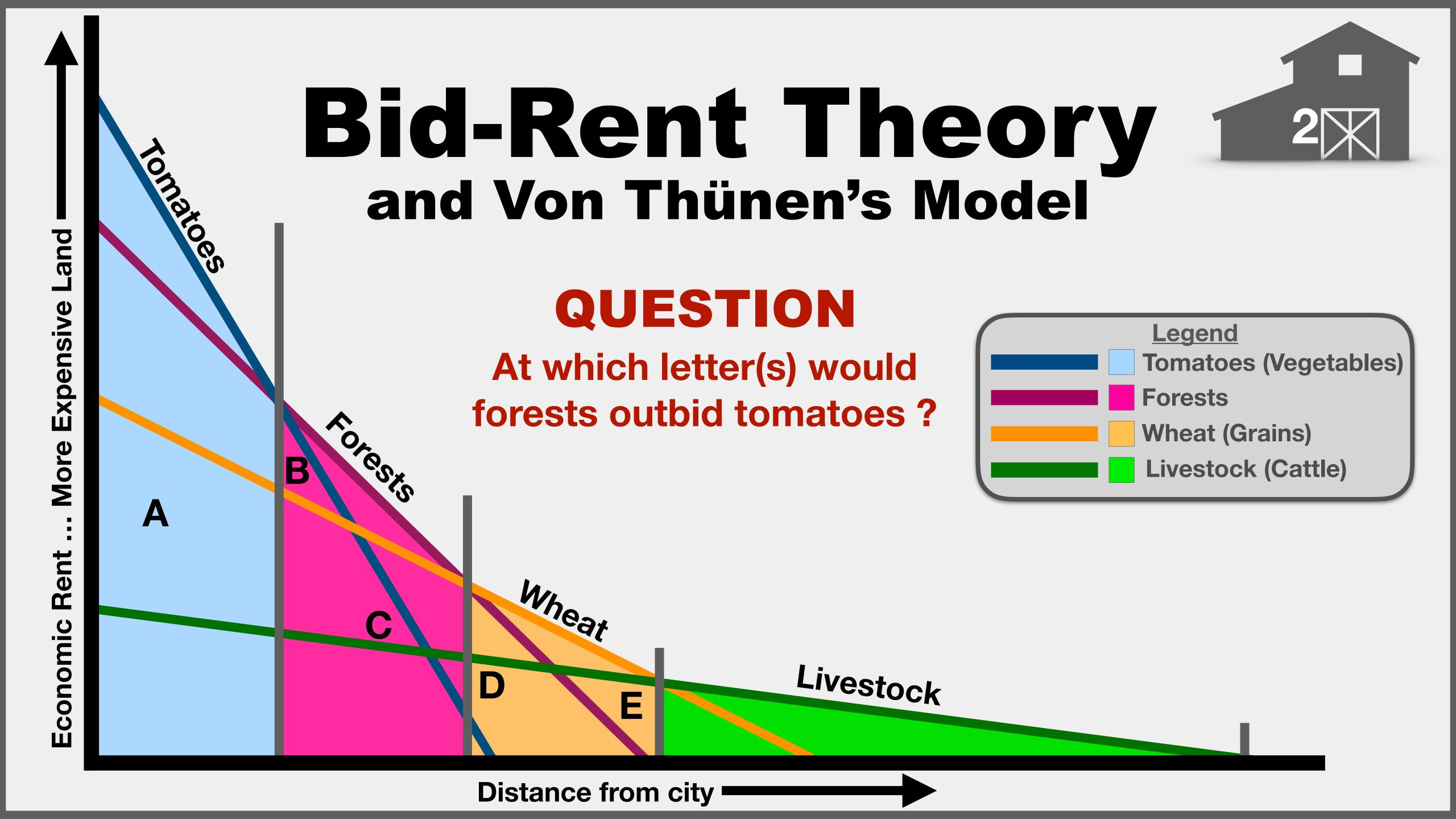
Wheat (Grains) begins to outbid forests and tomatoes.

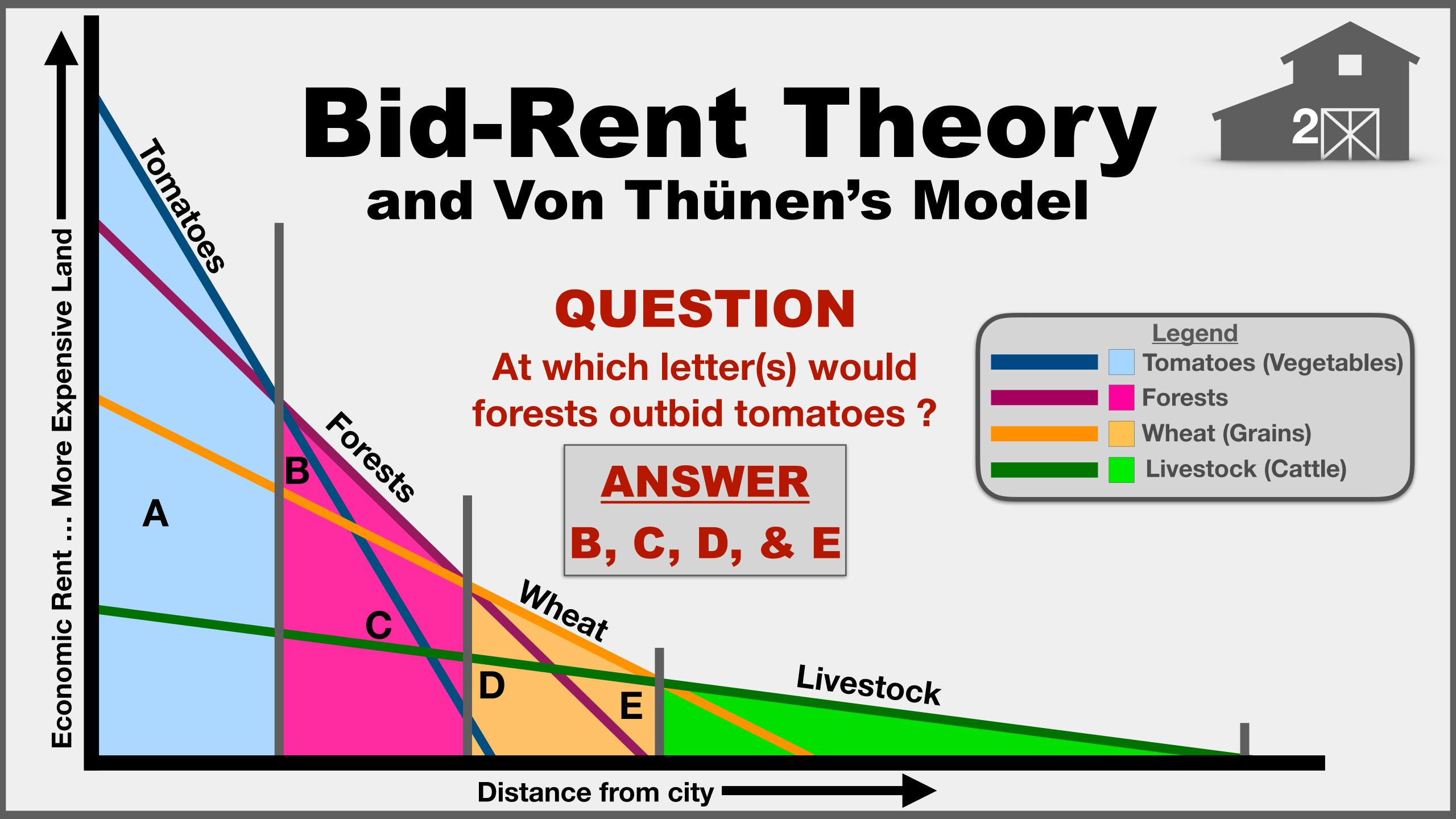
Where does wheat begin to outbid tomatoes?

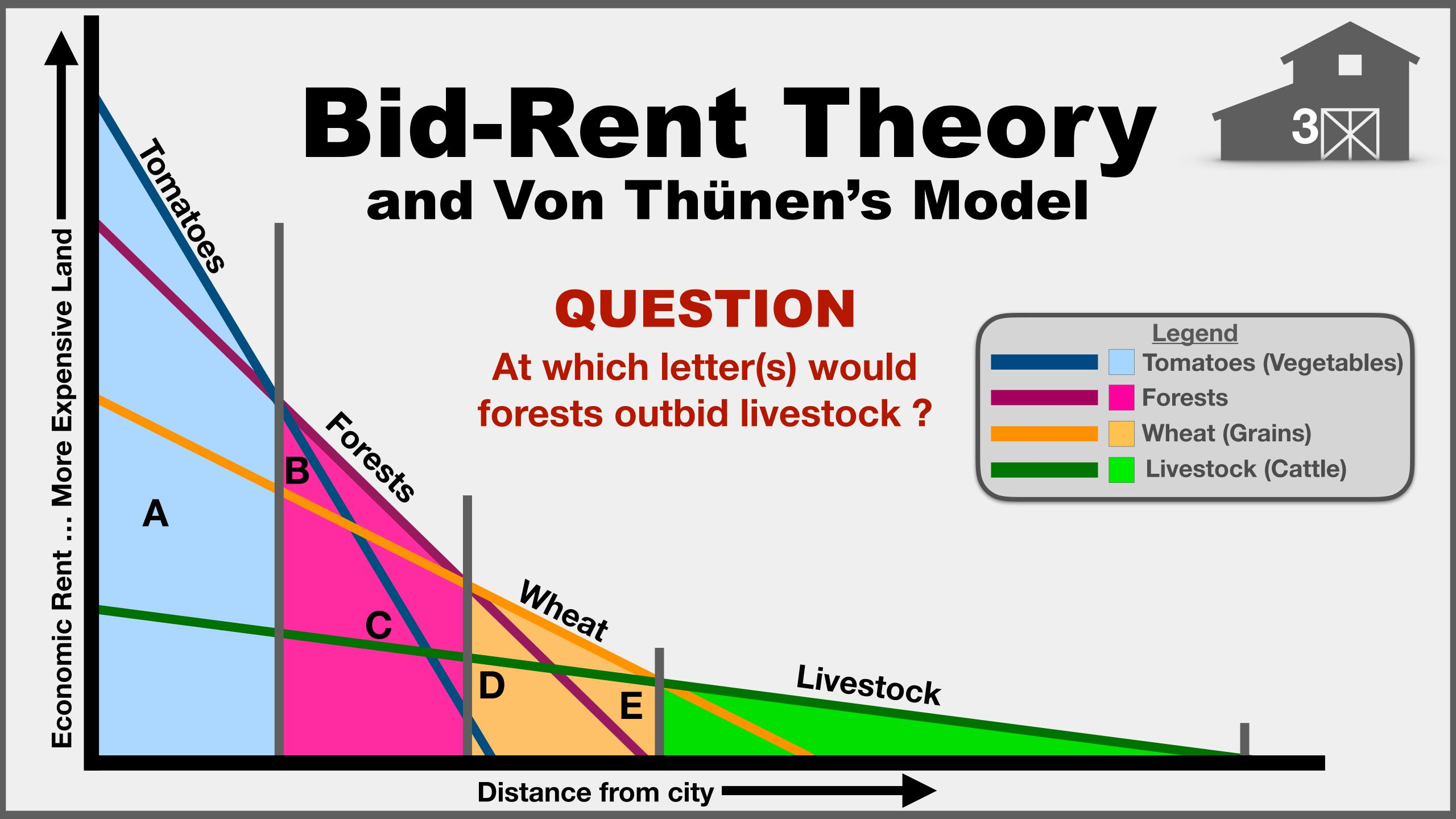


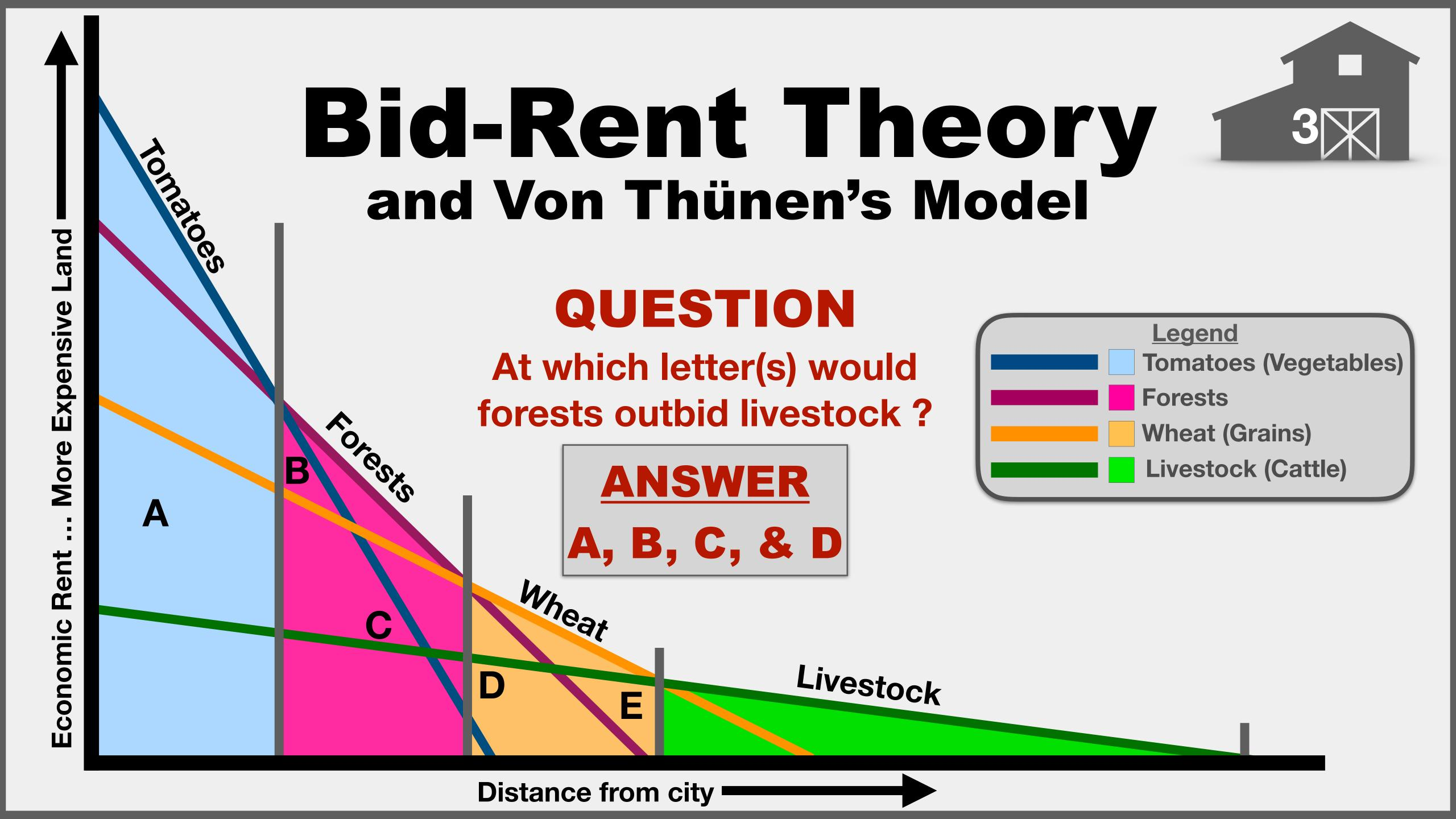


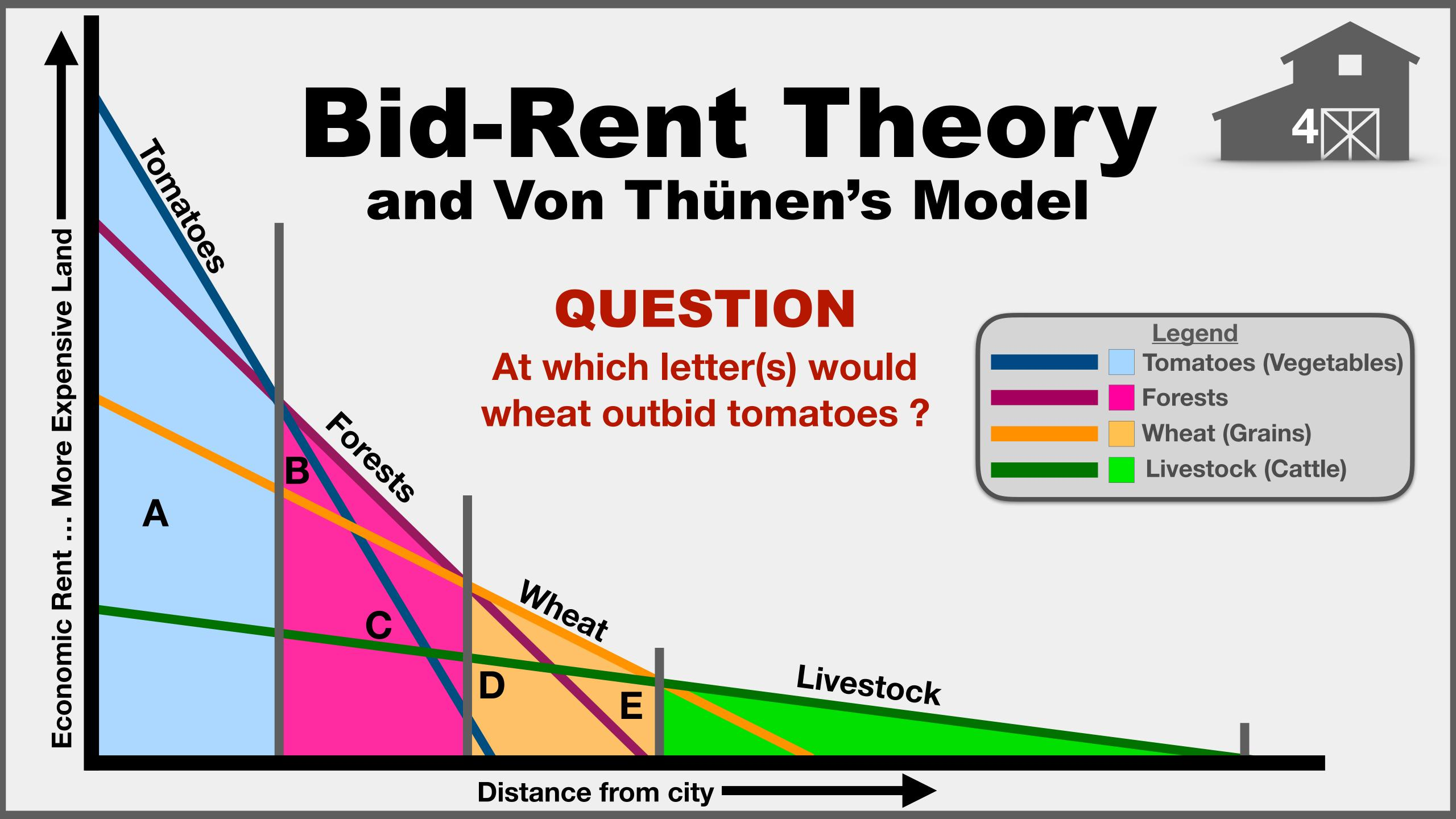


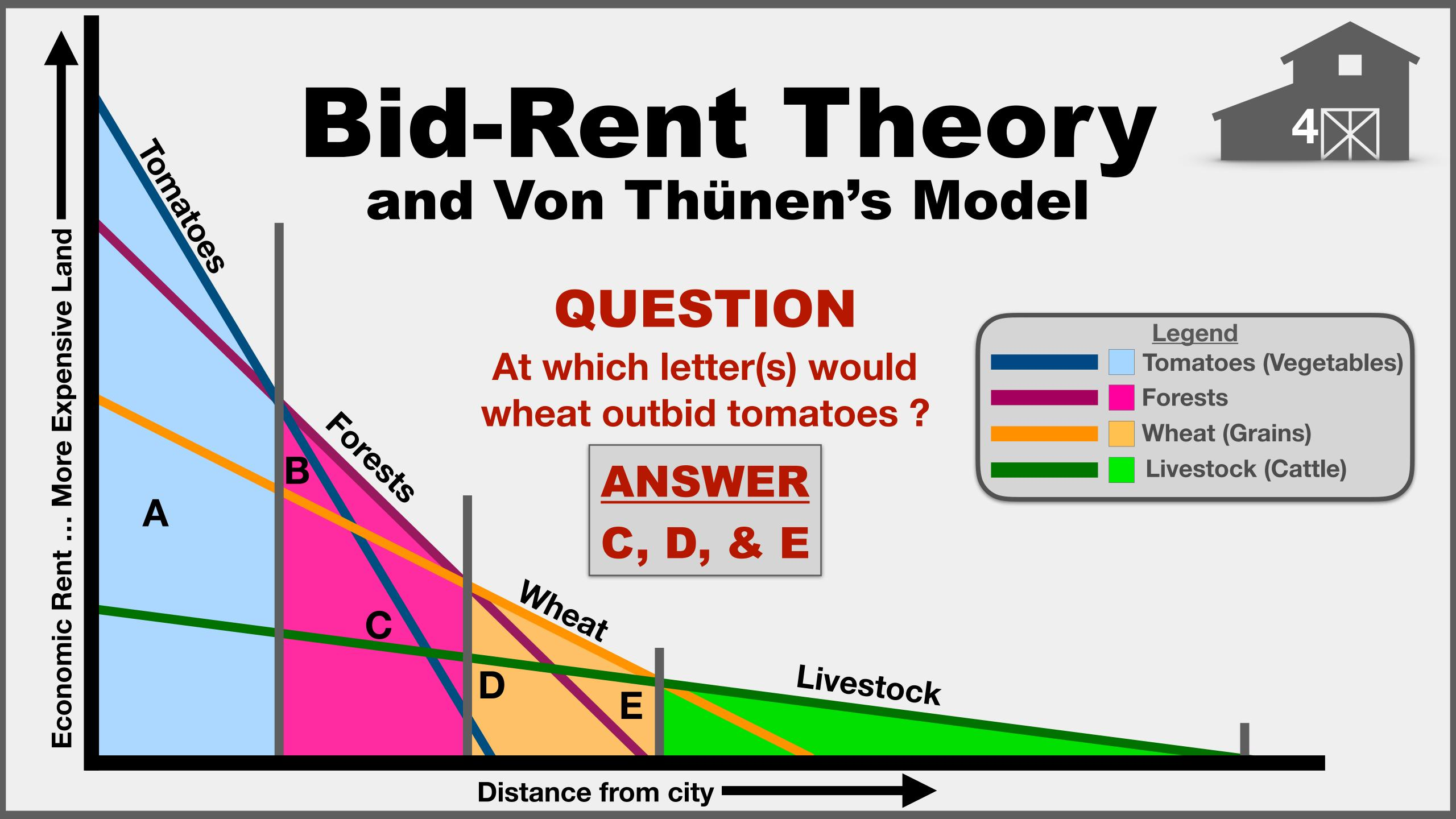


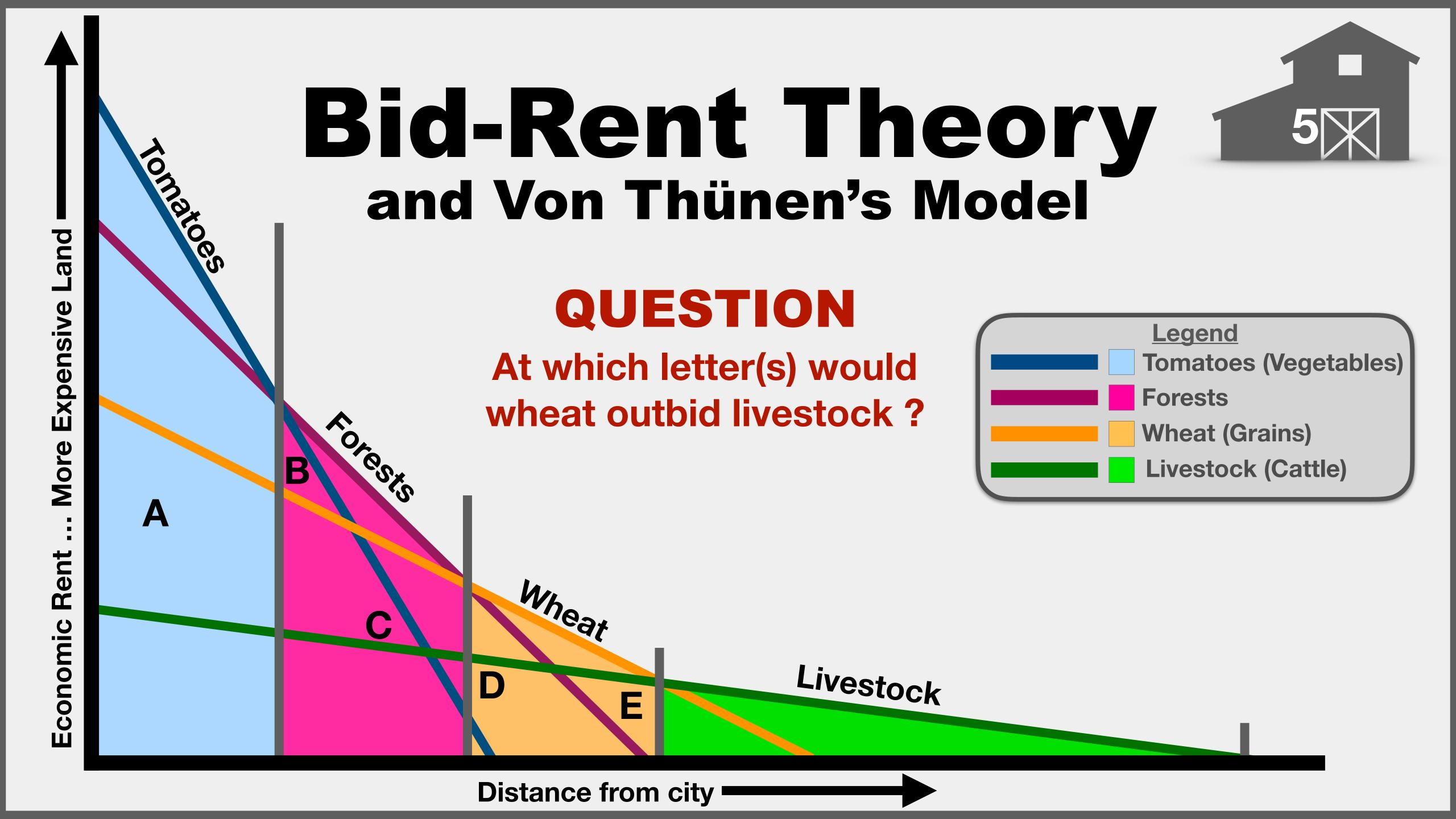


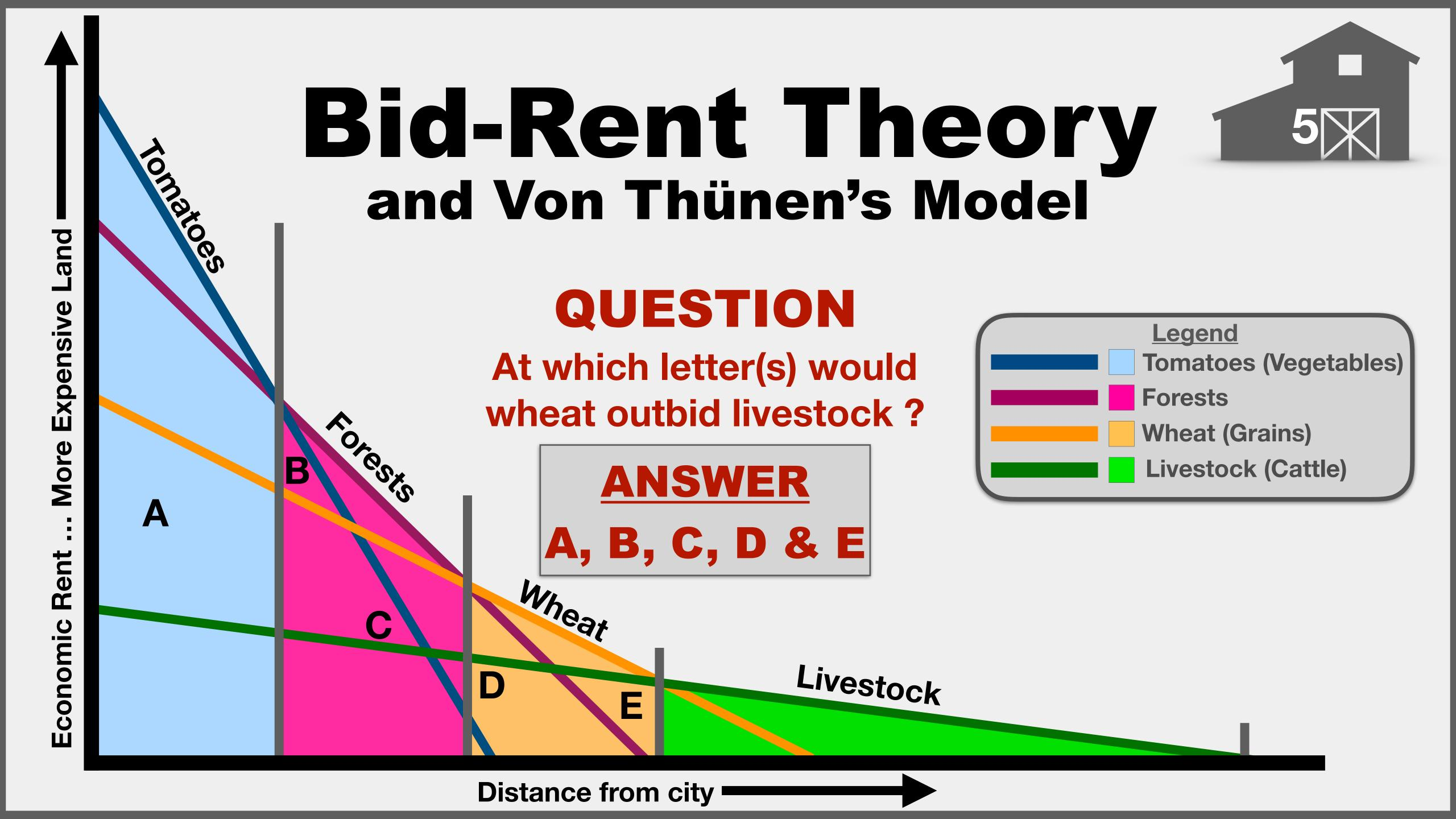


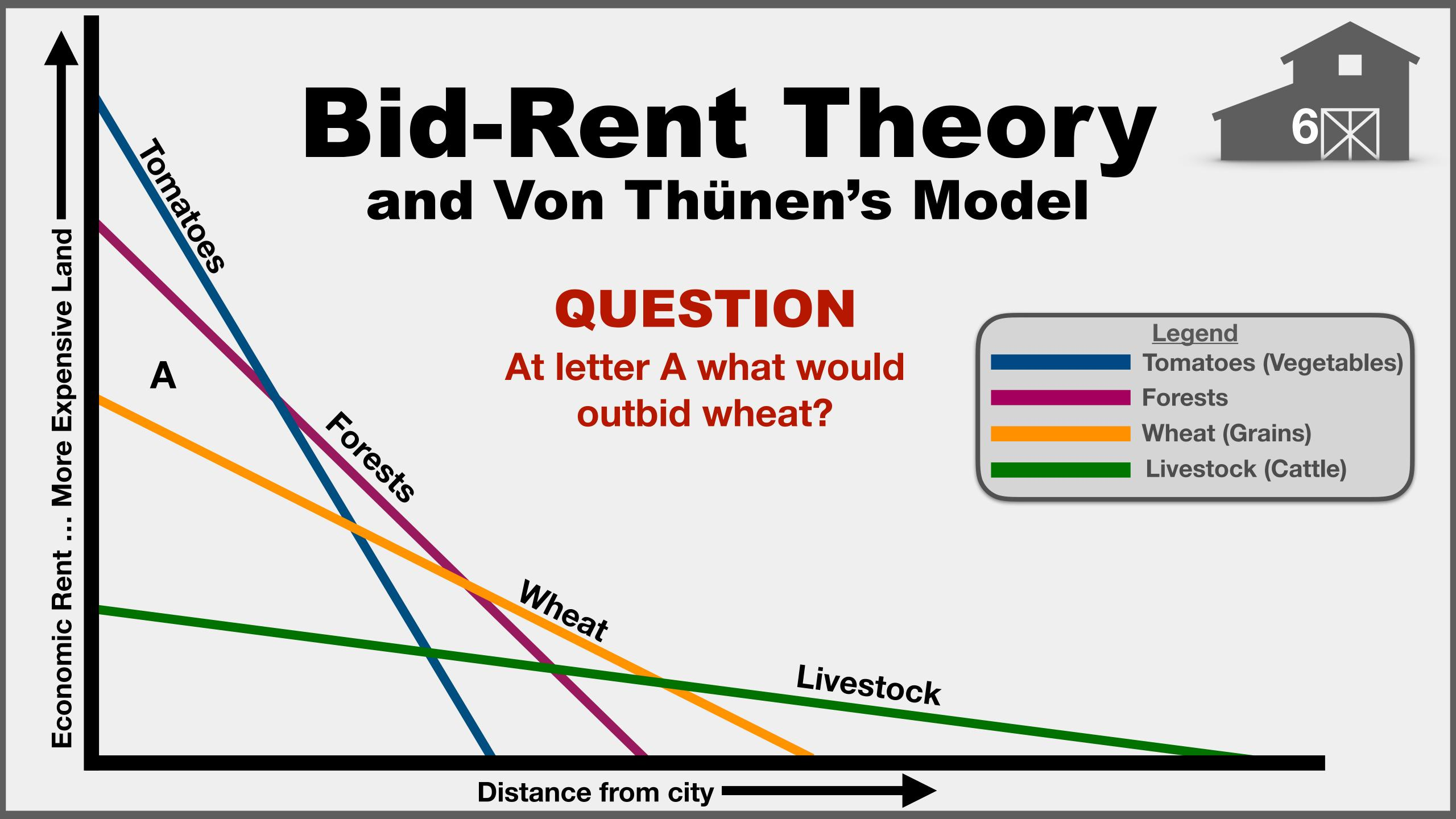


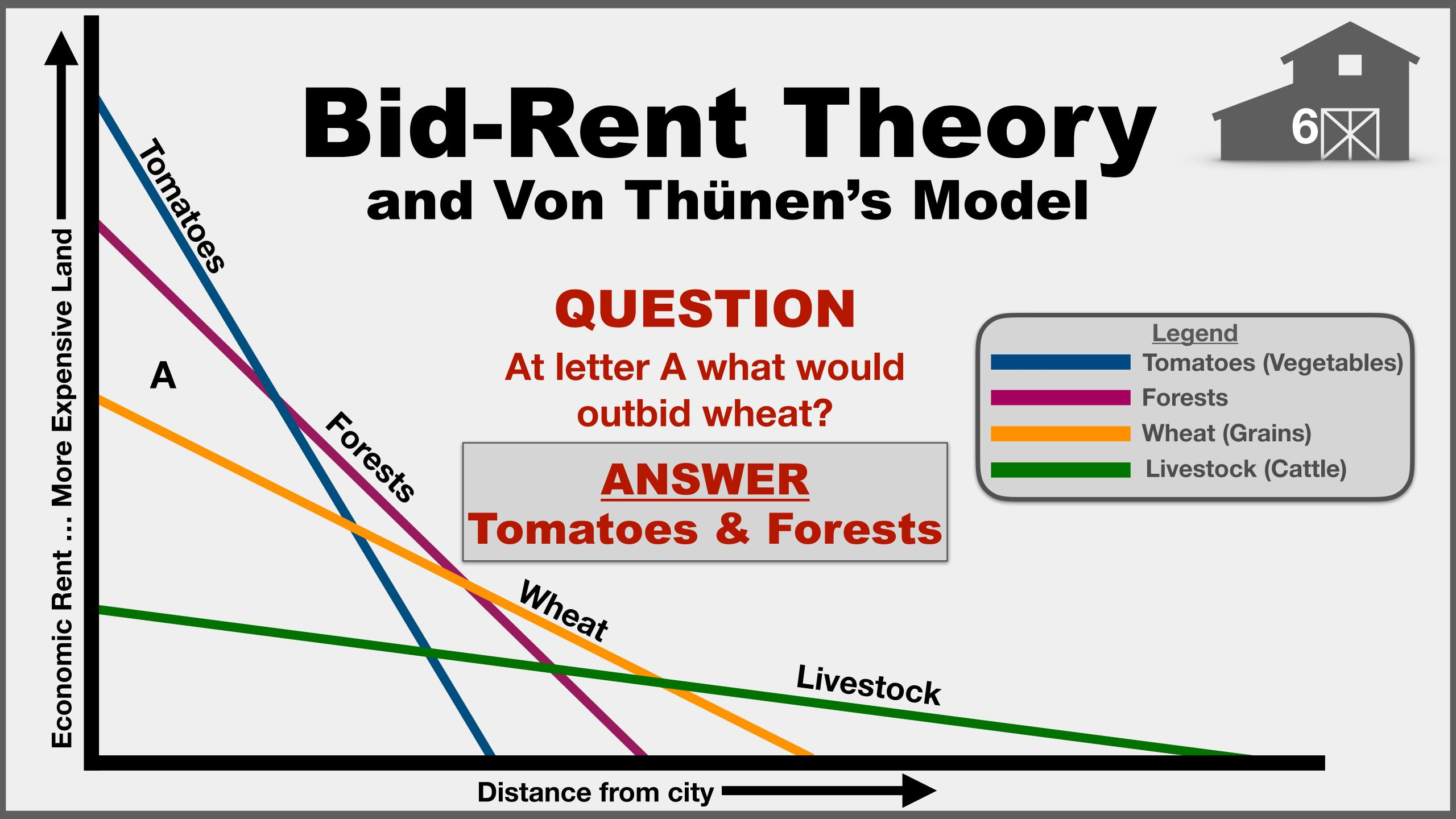


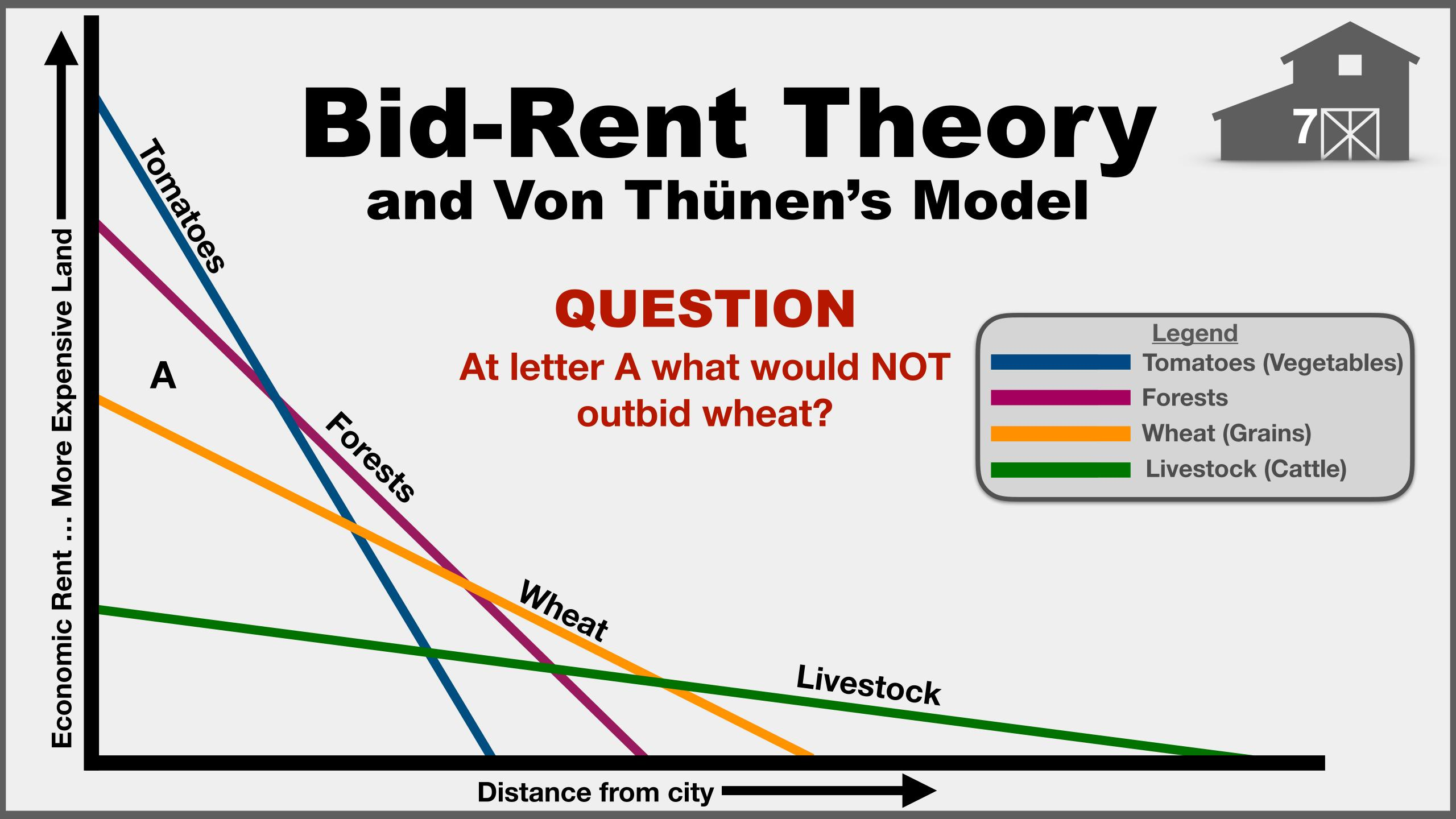


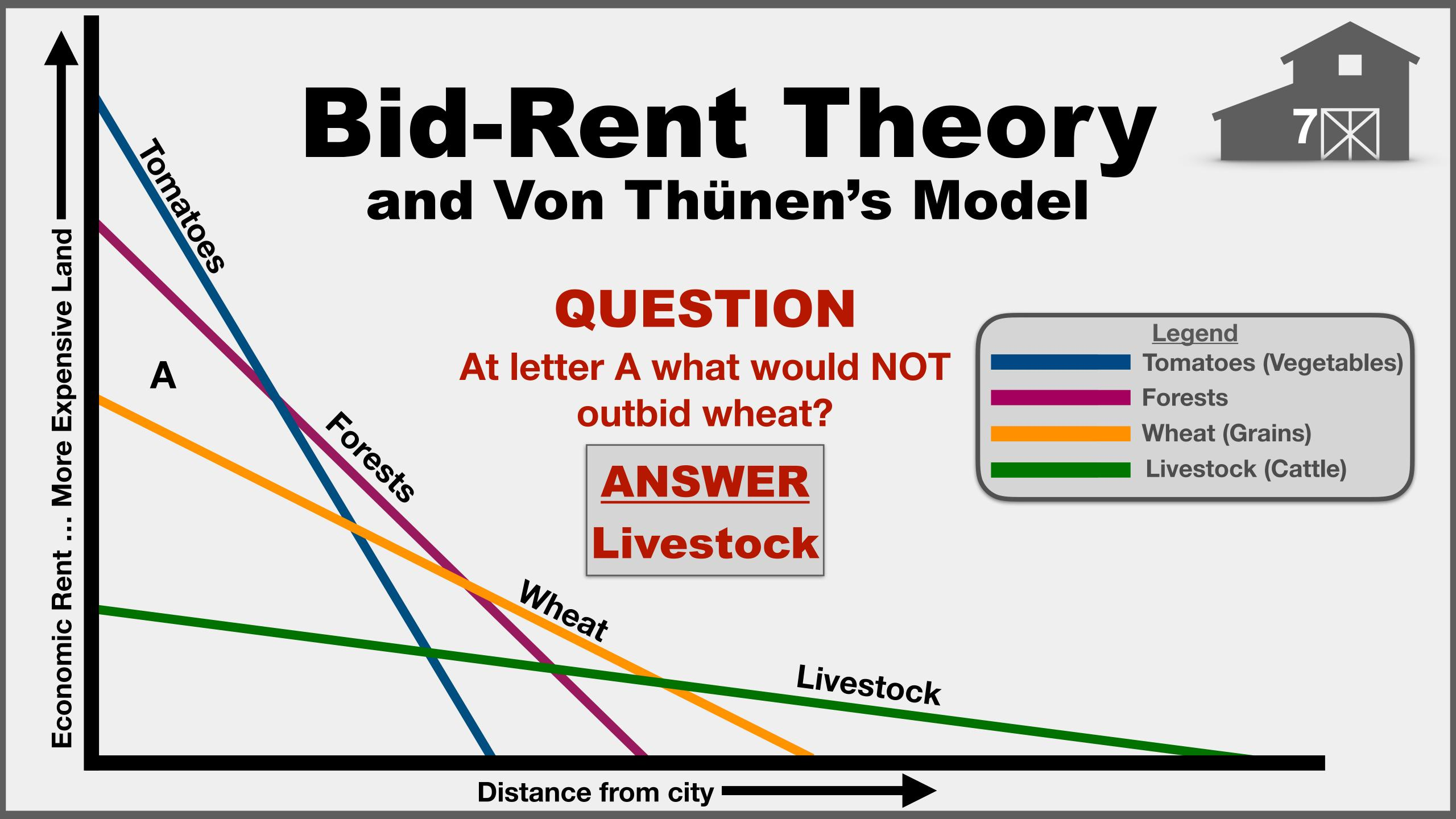


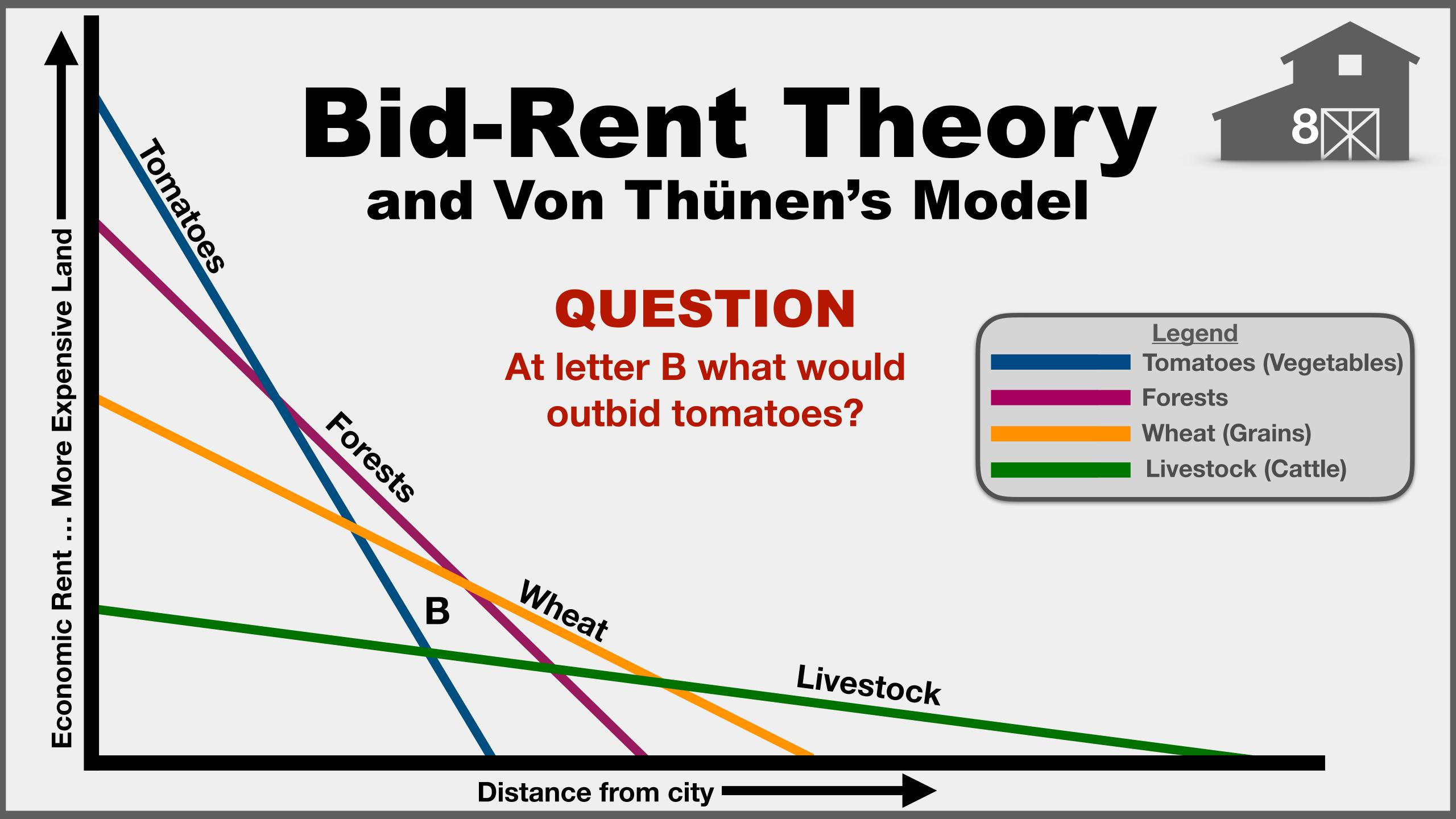


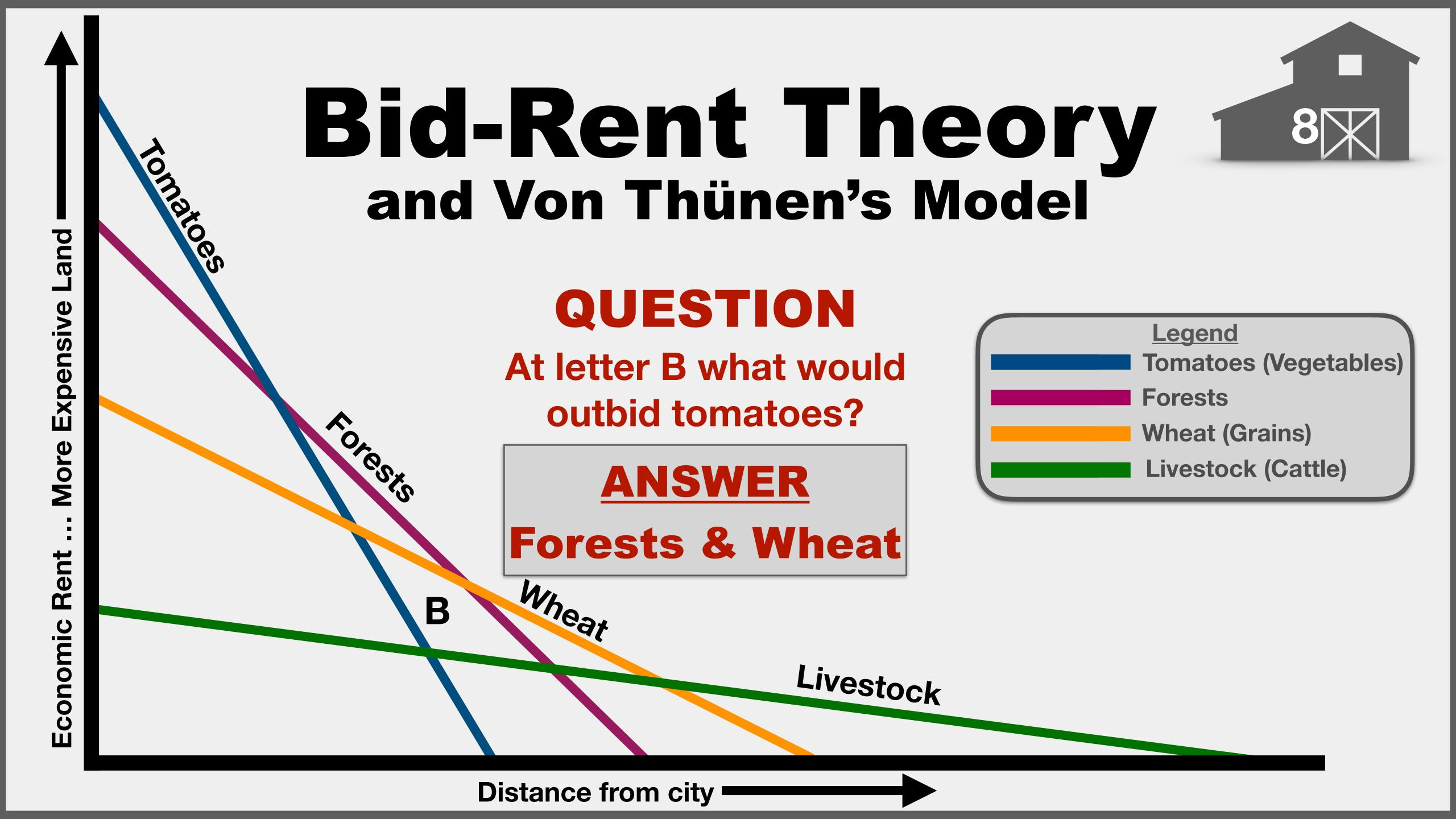


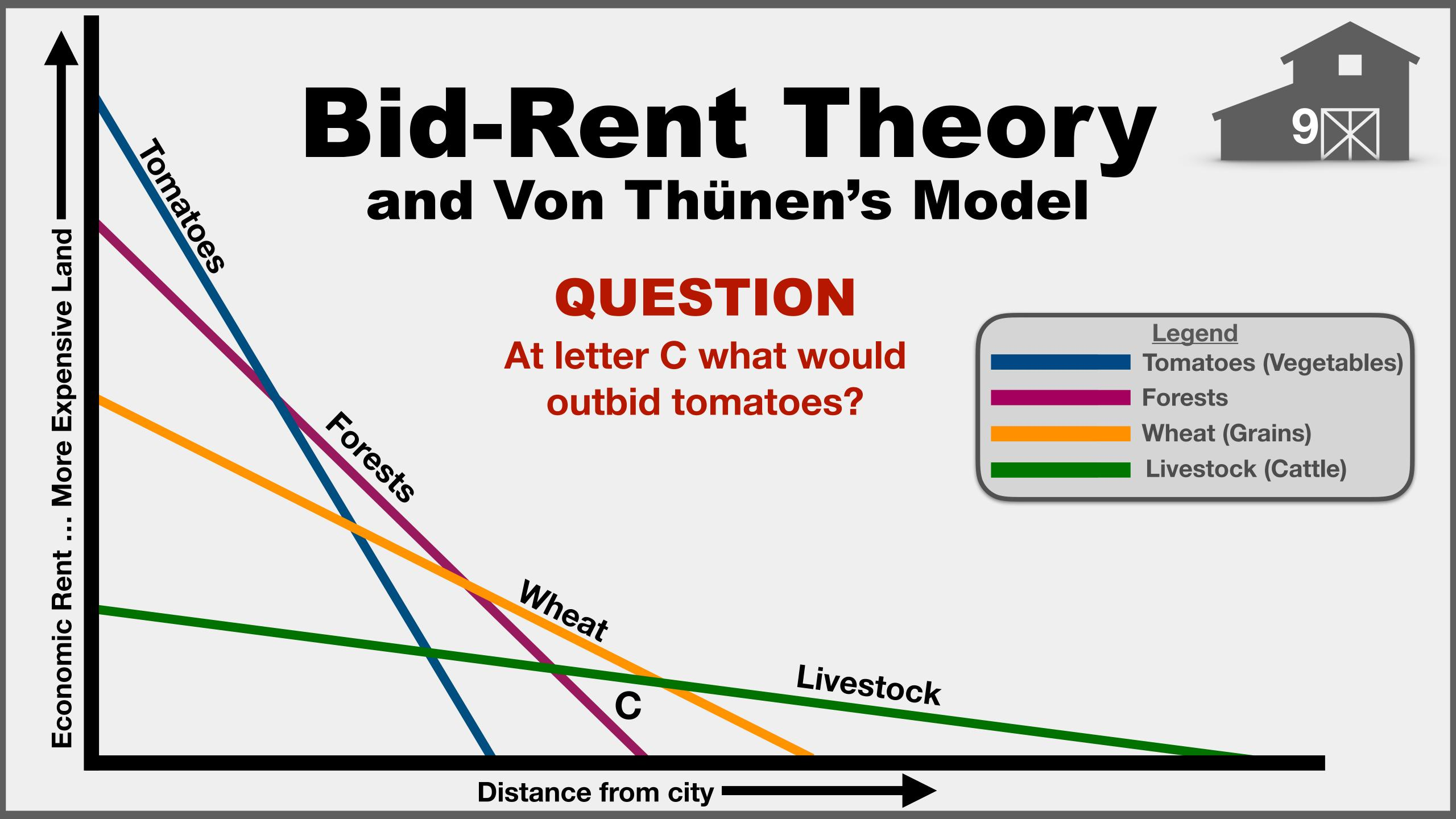


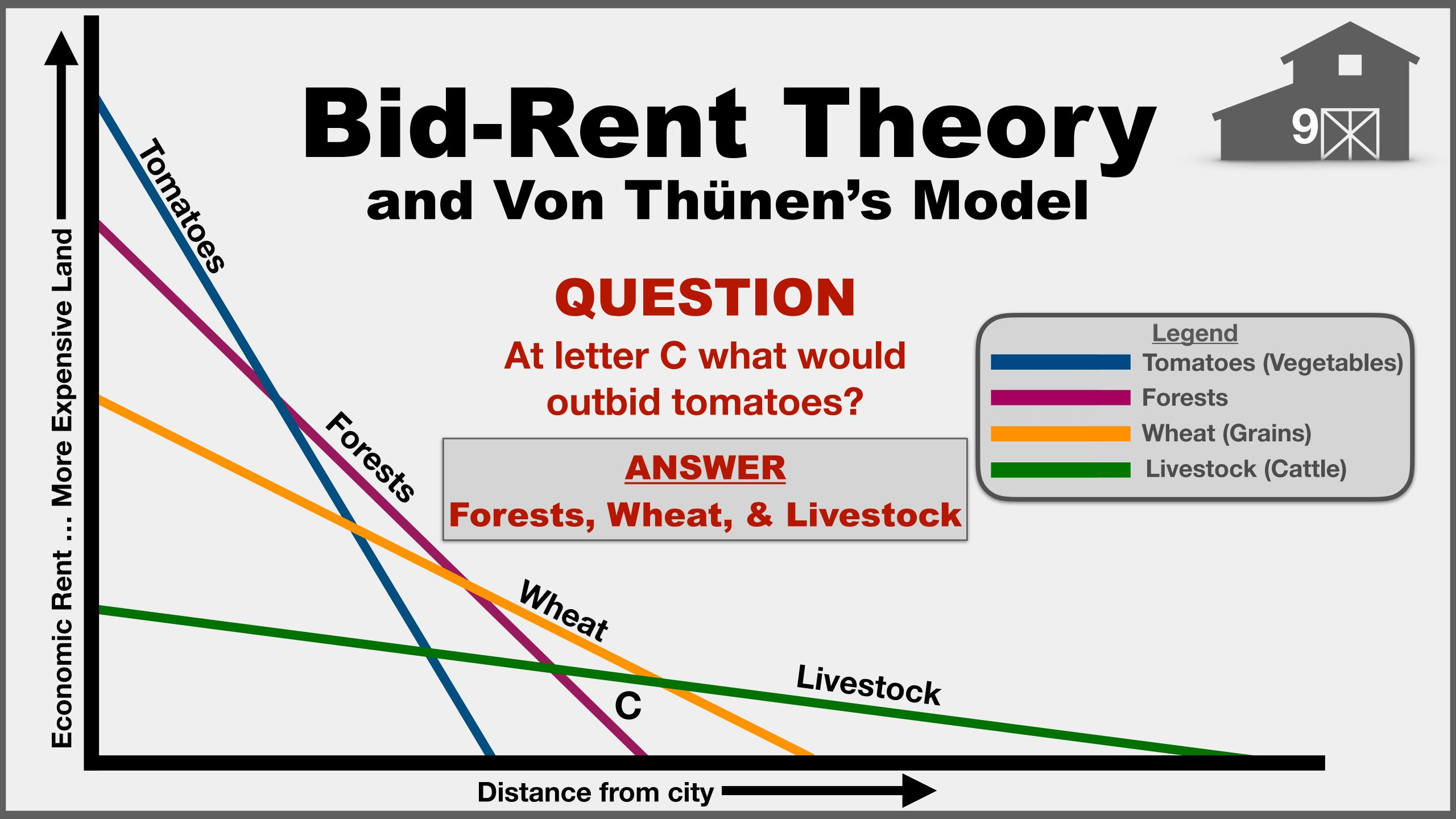












Bid-Rent Theory

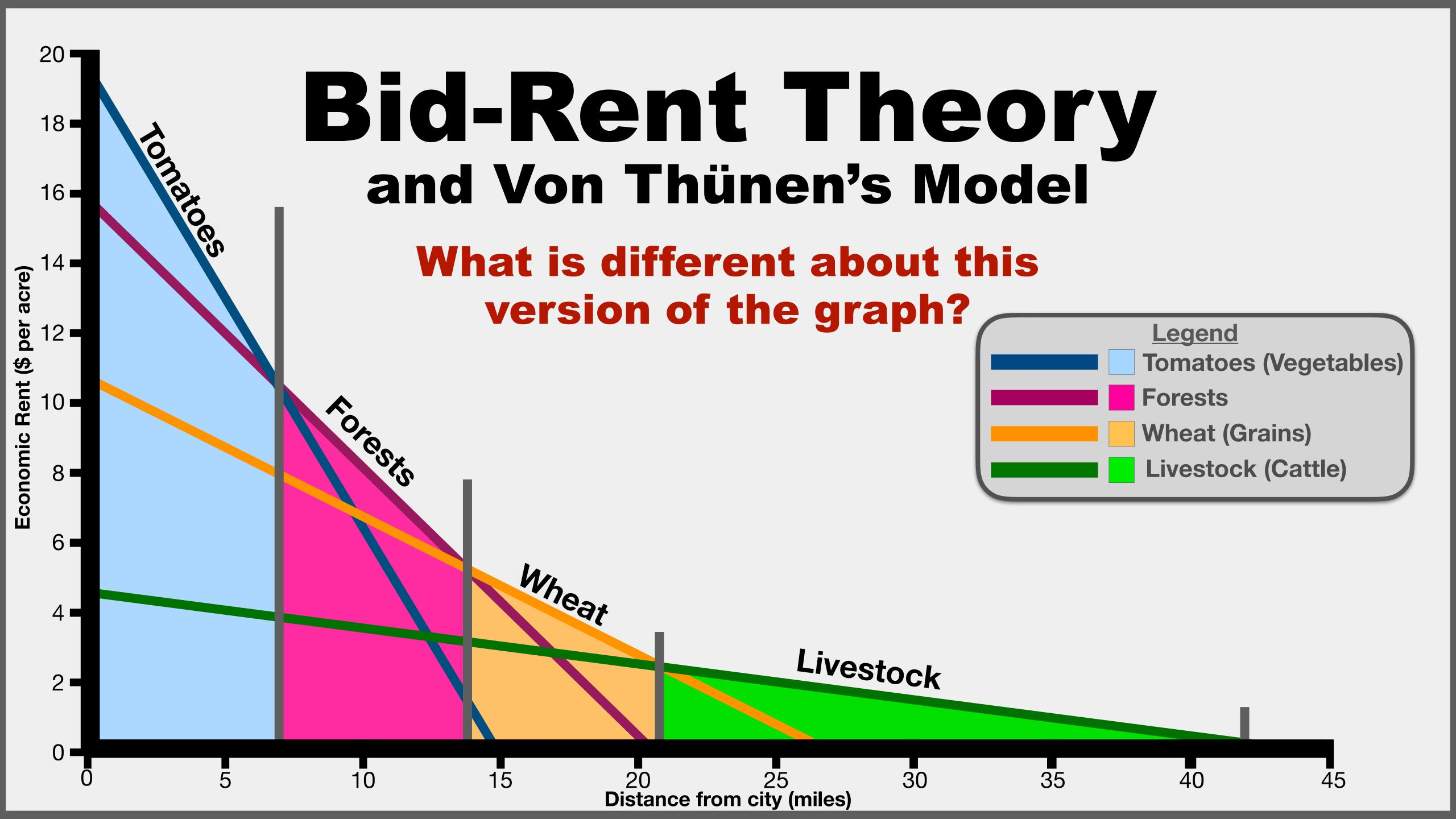
and Von Thünen's Model

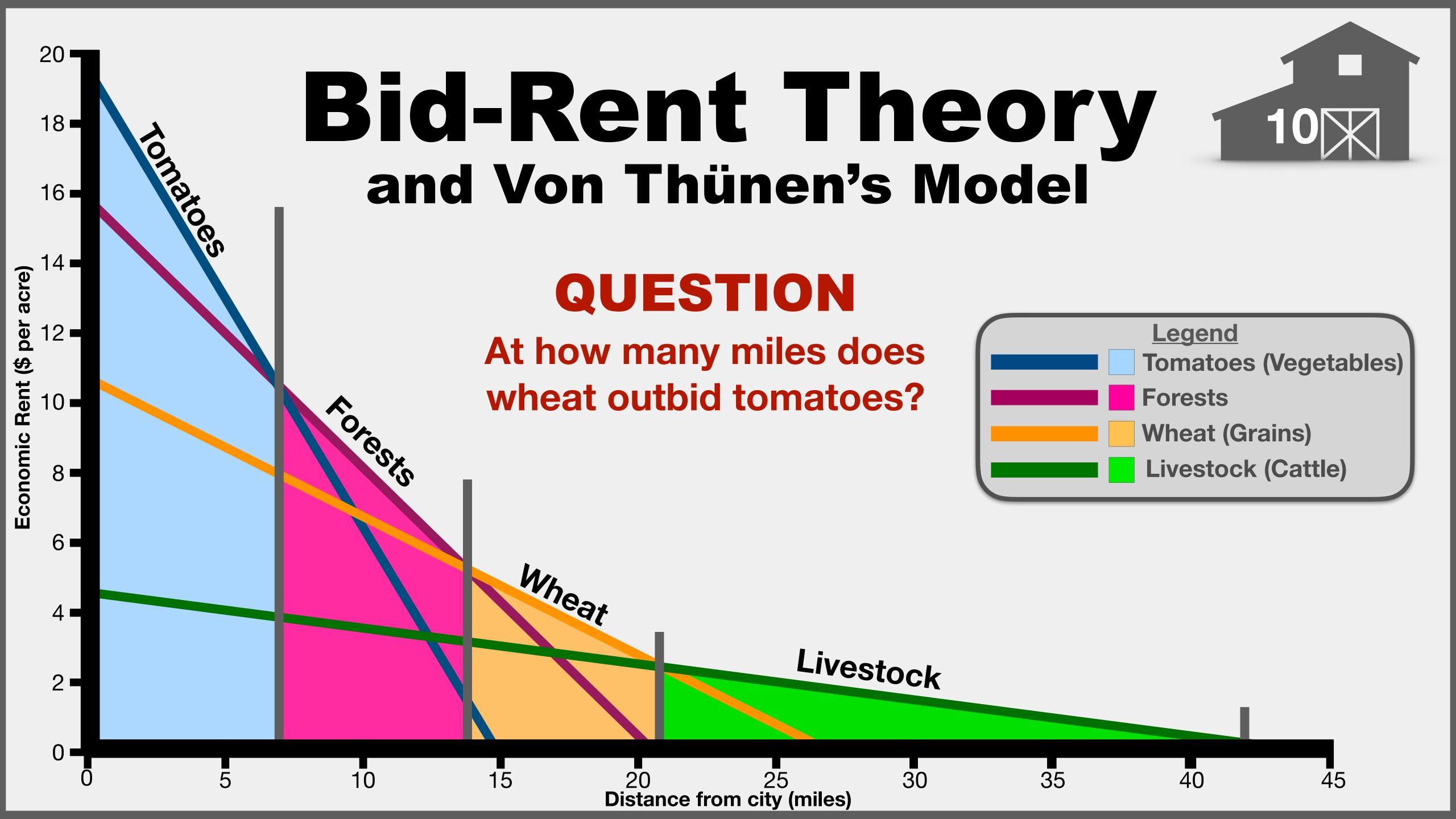
CUESTICES (Vegetables)

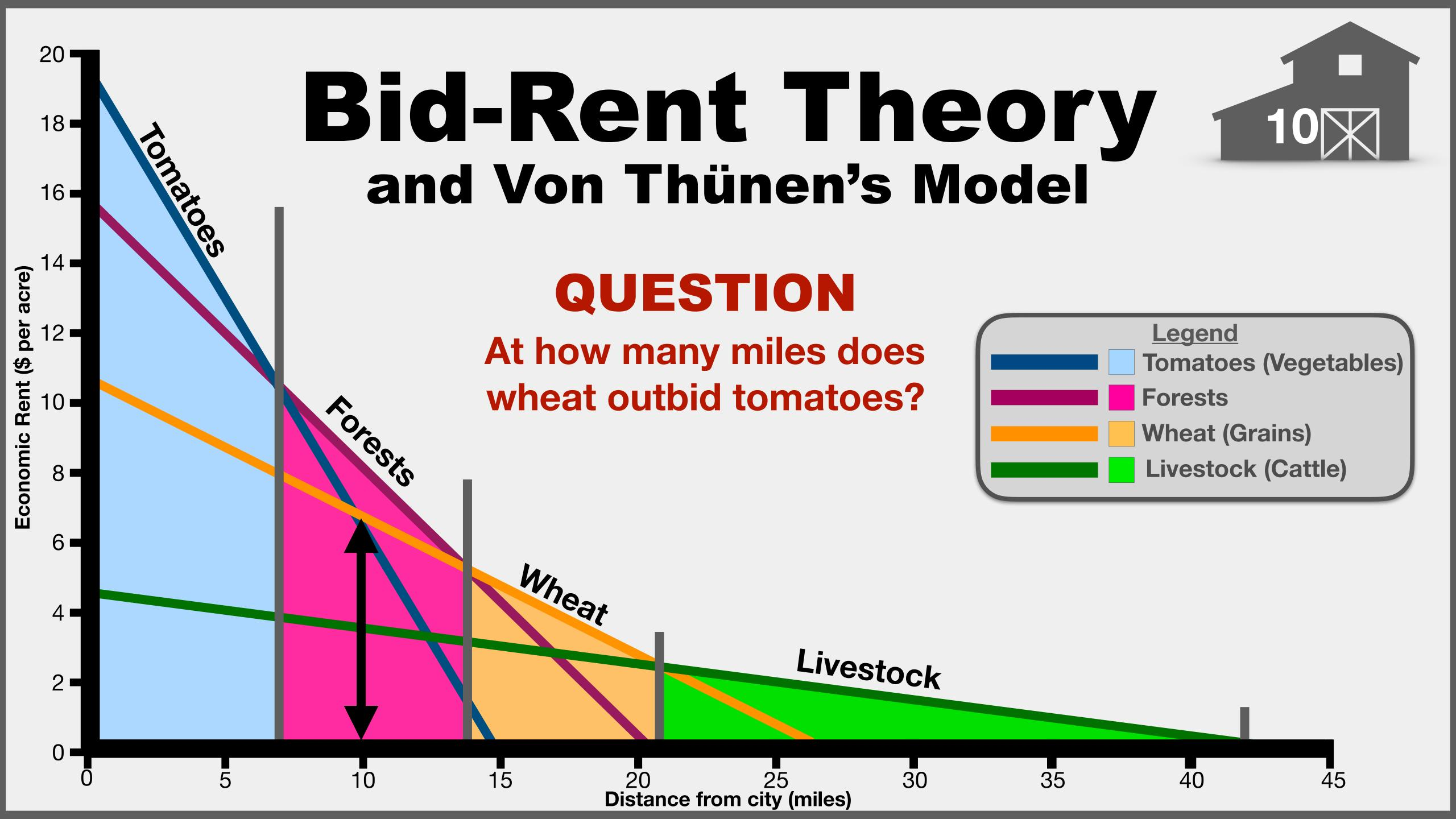
With the Values on the x-axis and y-axis.

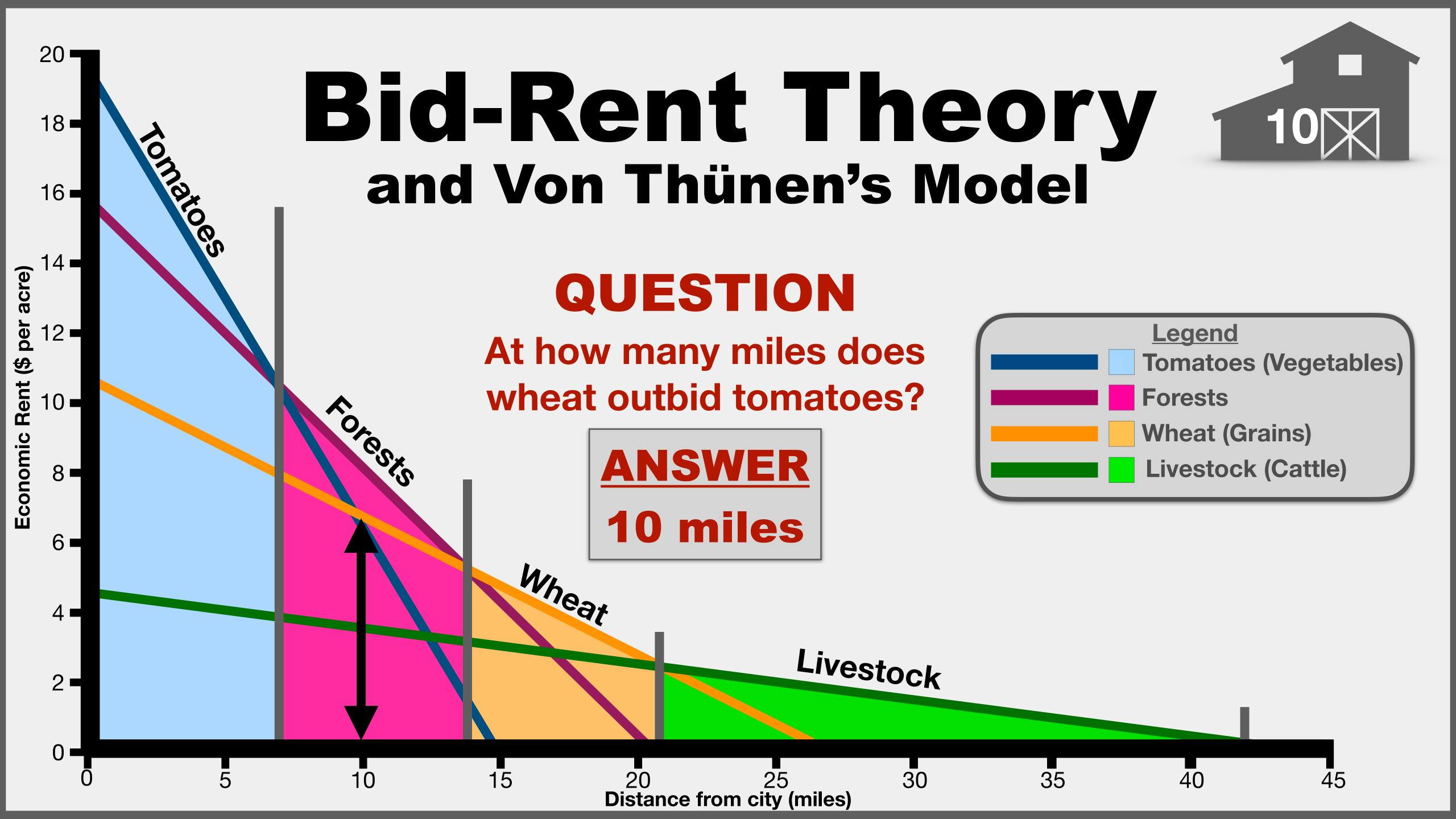
Wheat

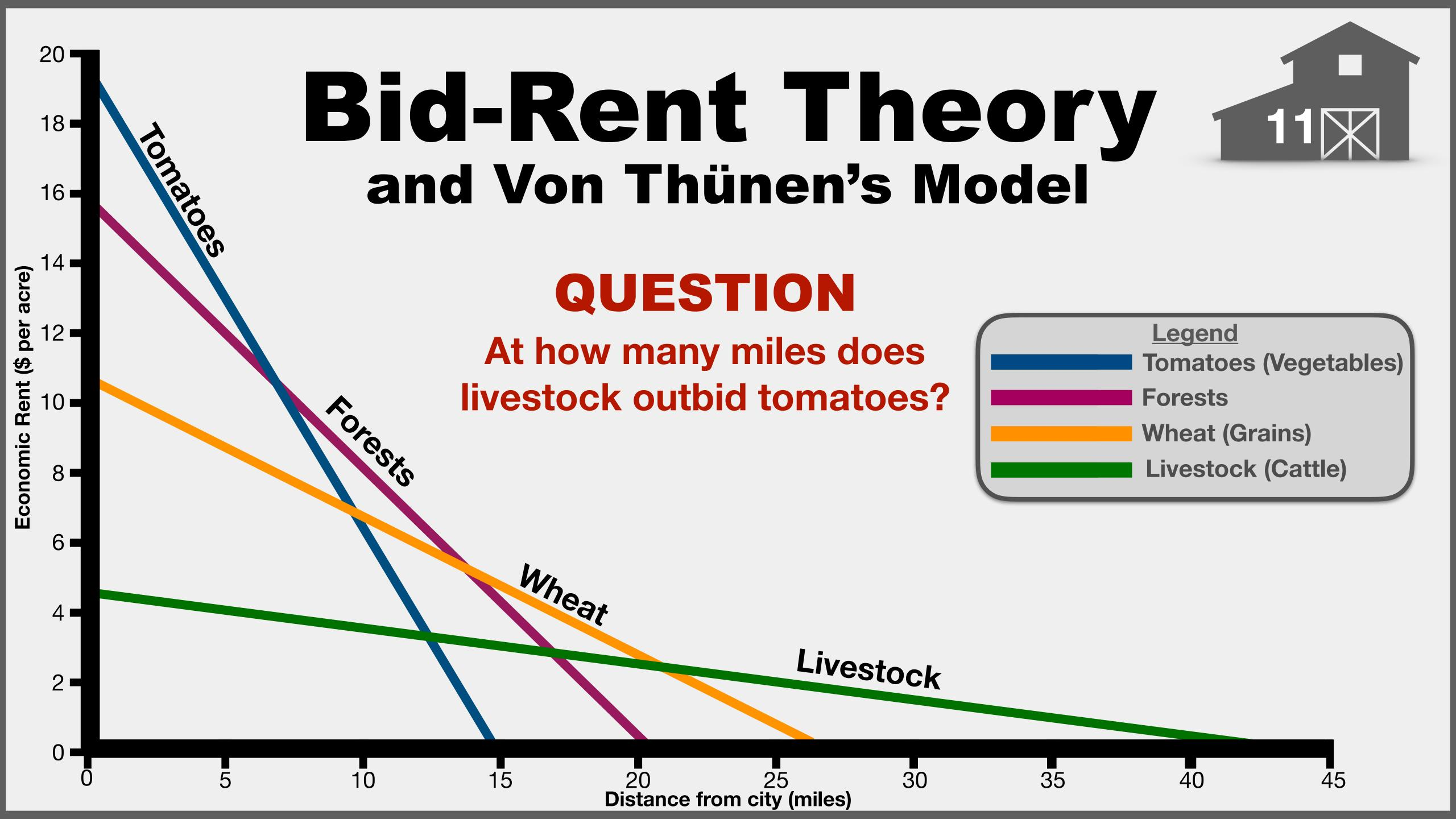


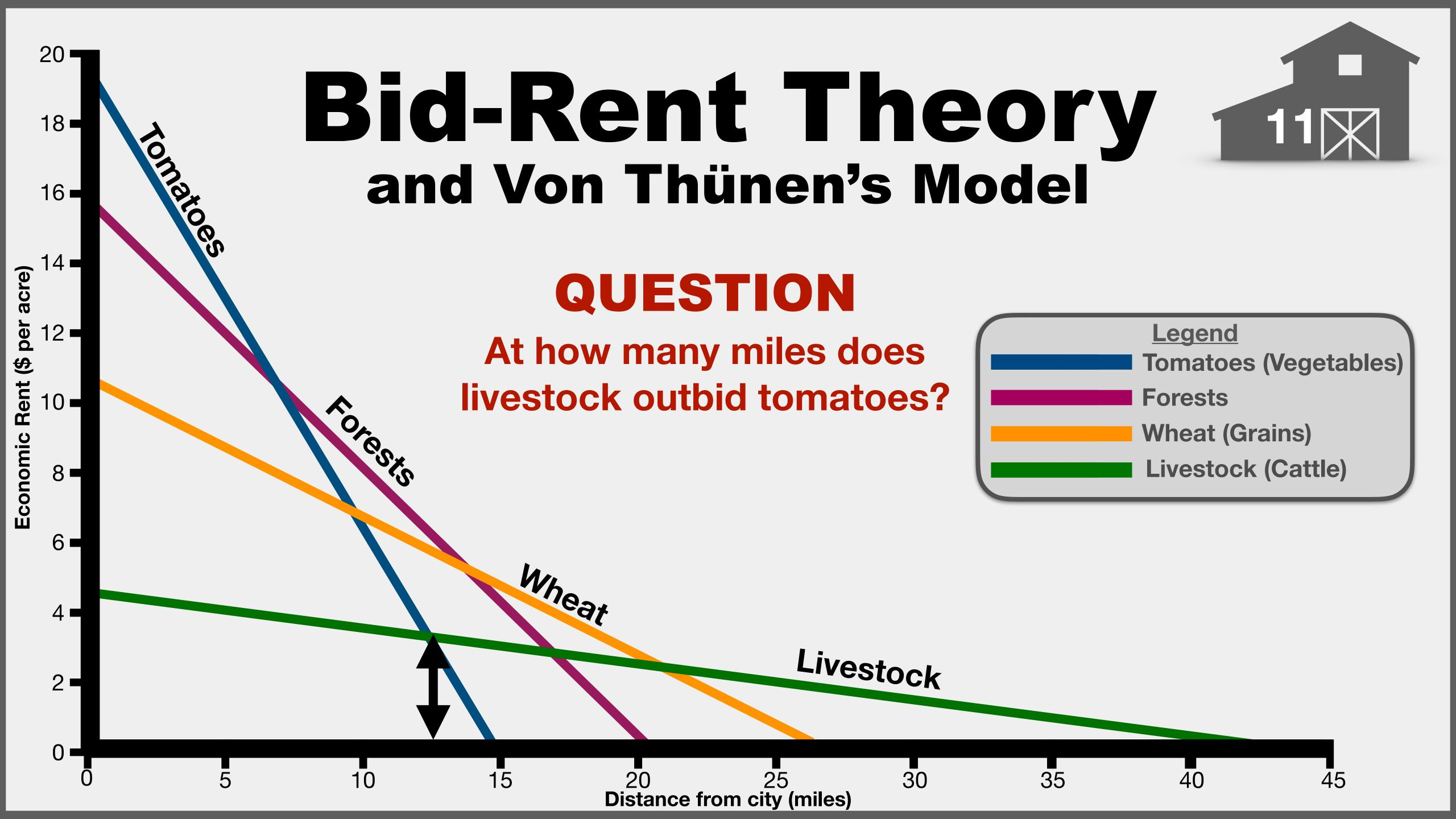


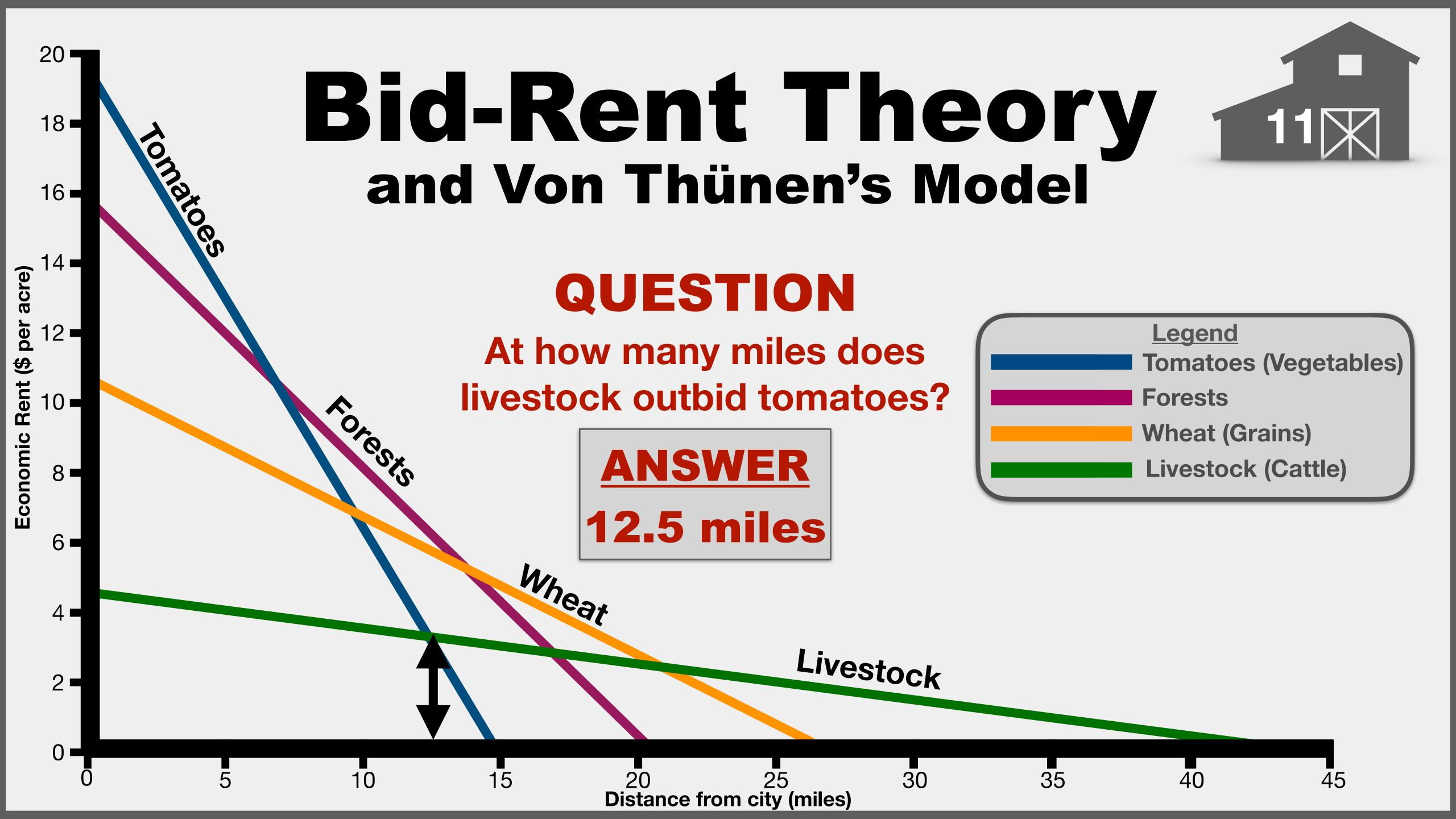


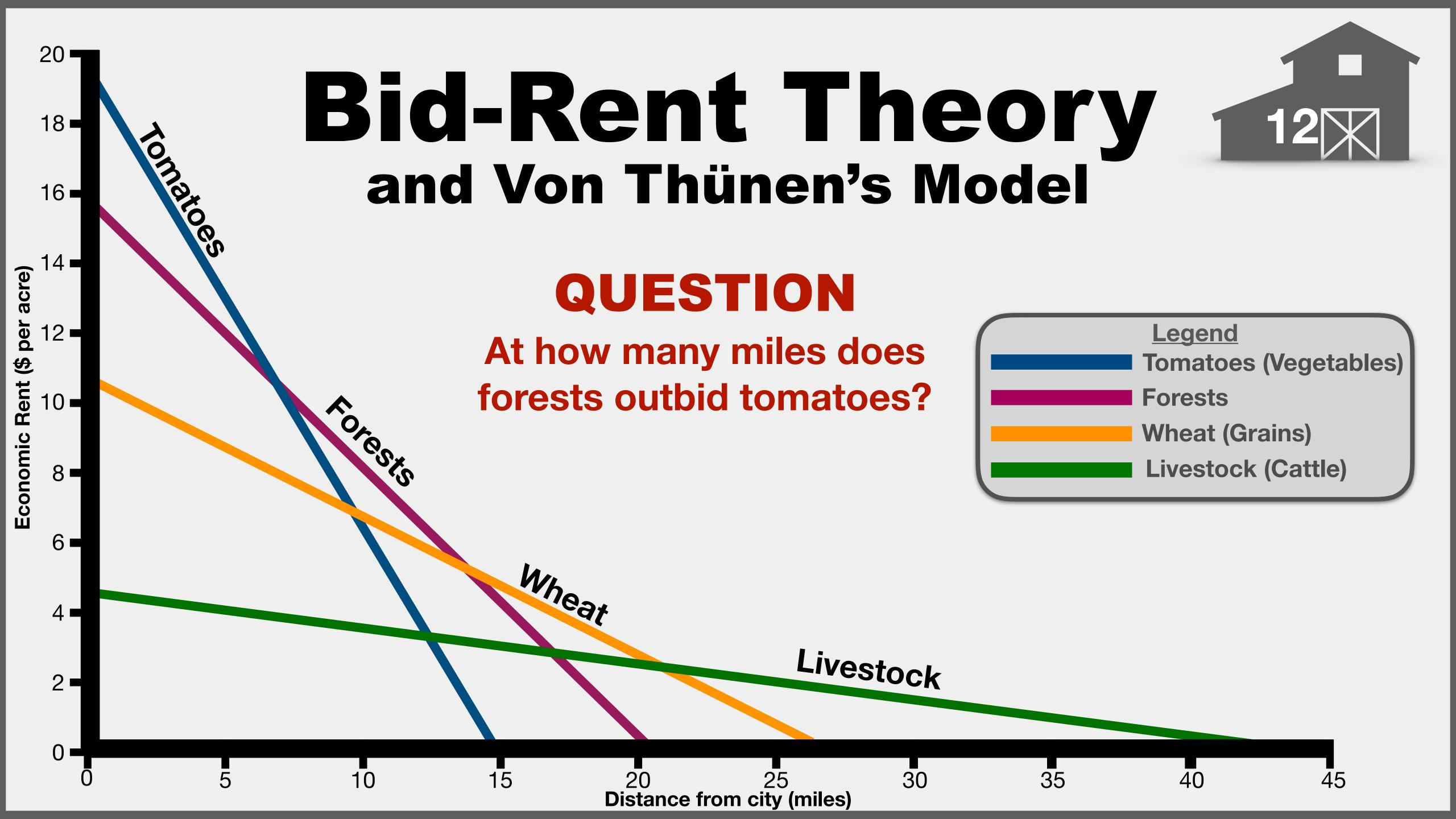


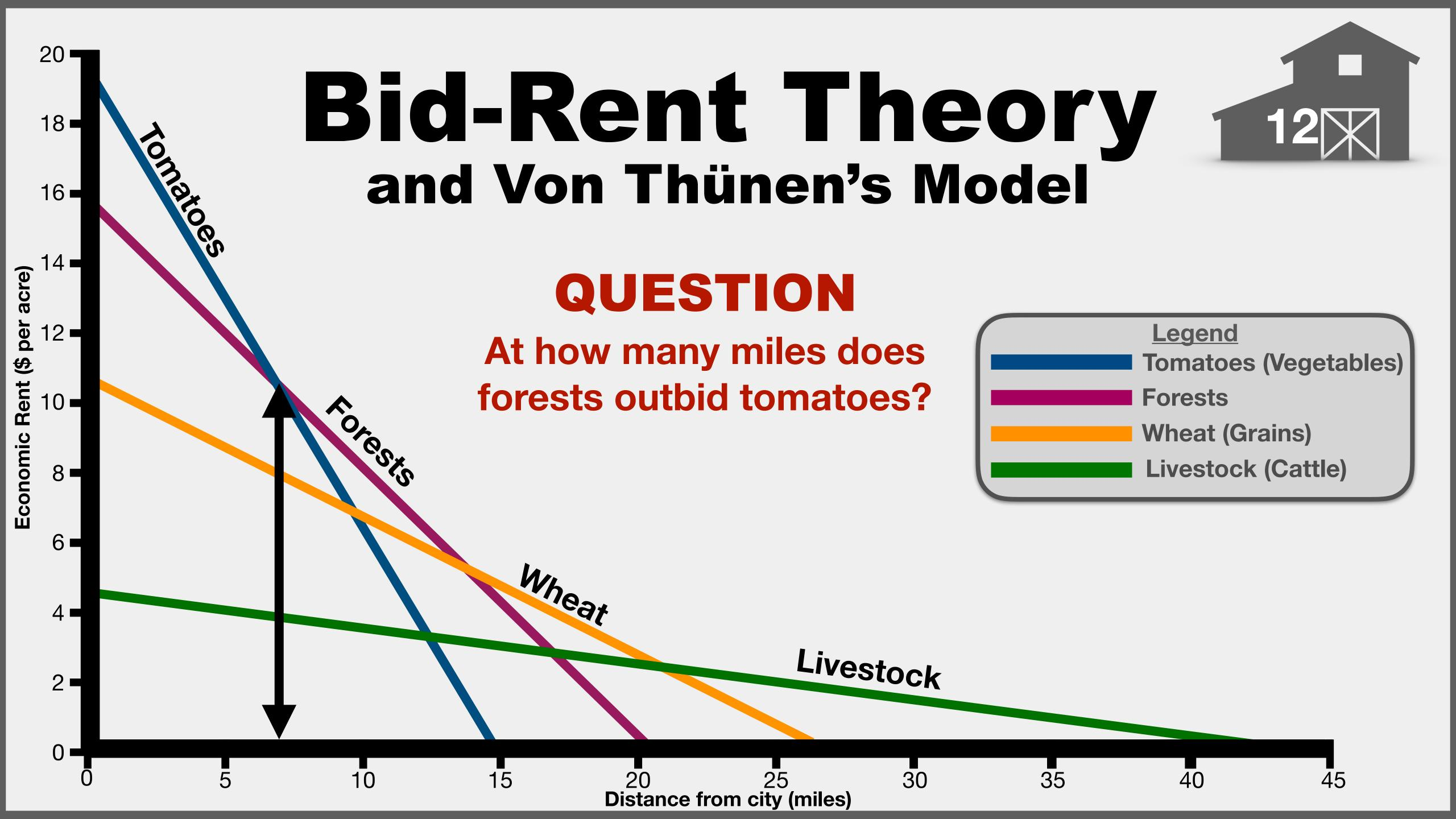


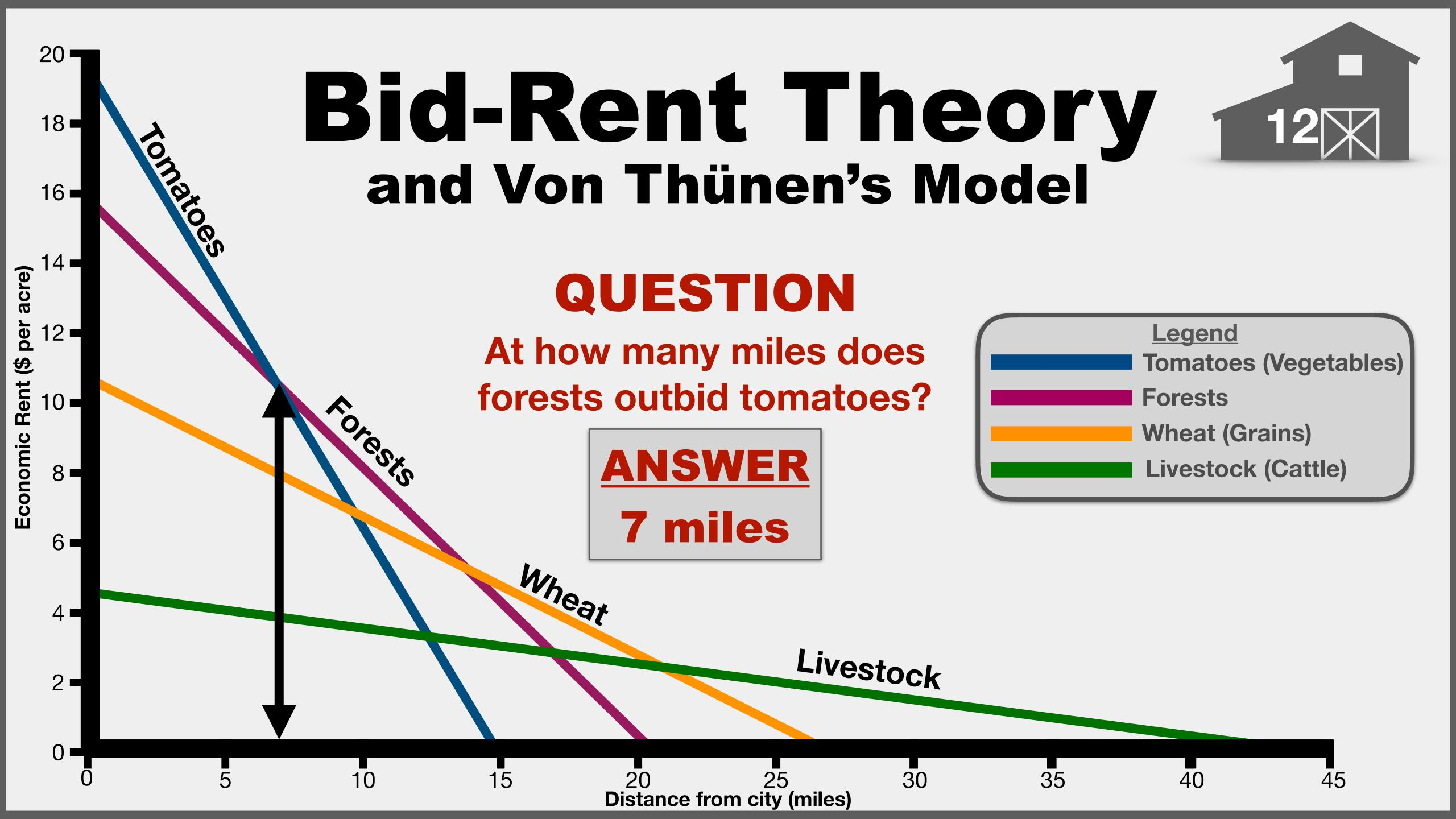


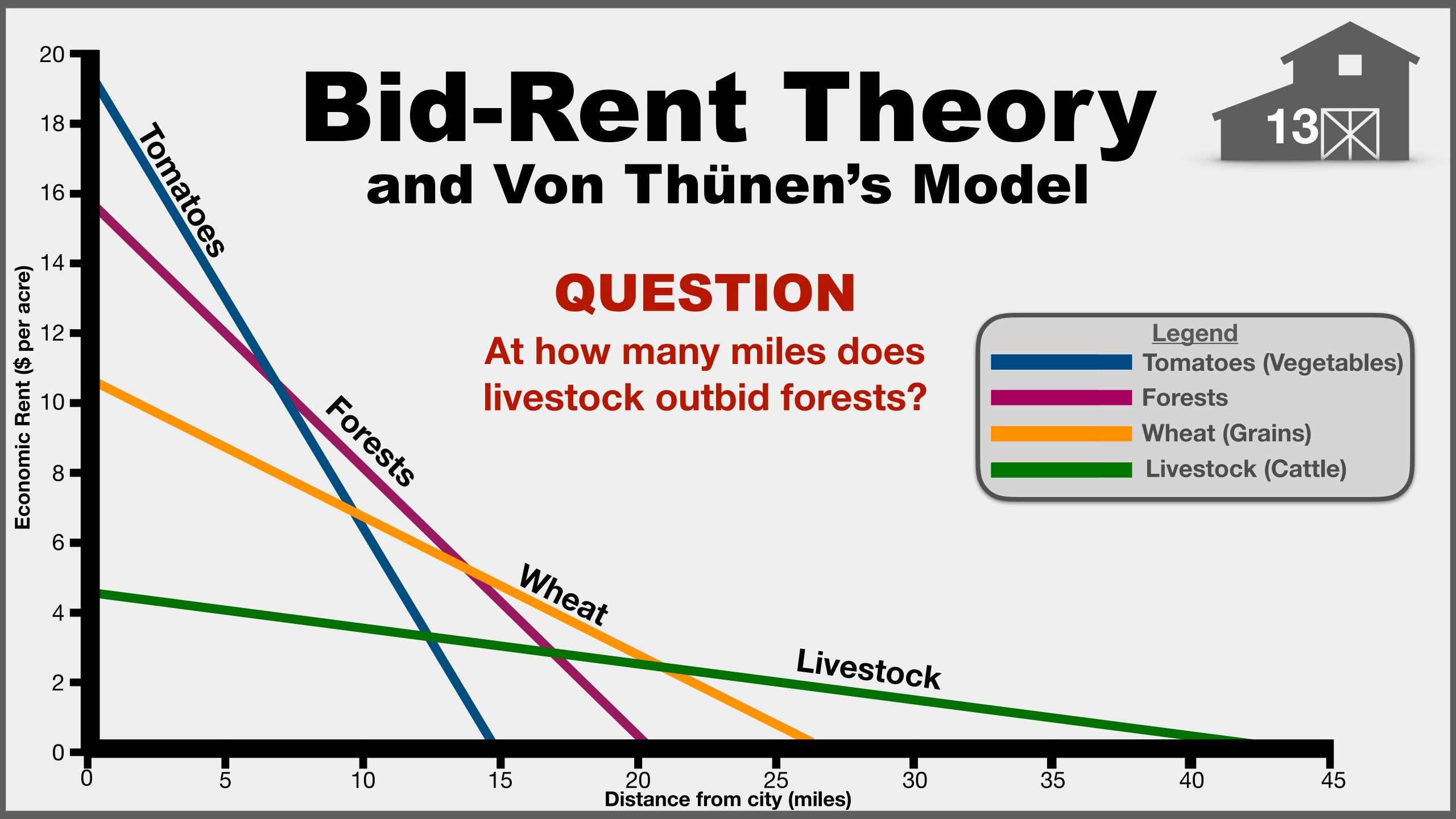


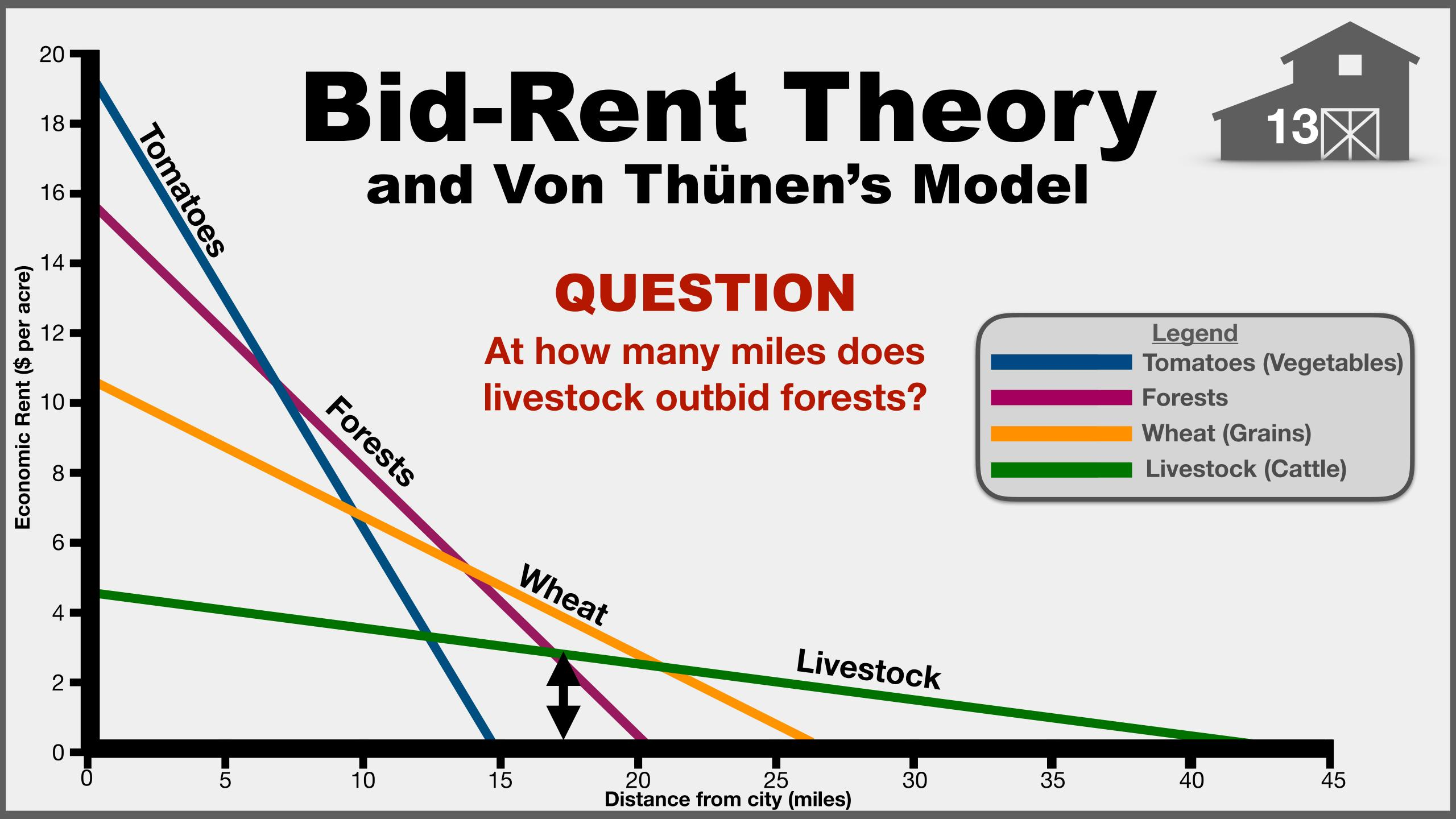


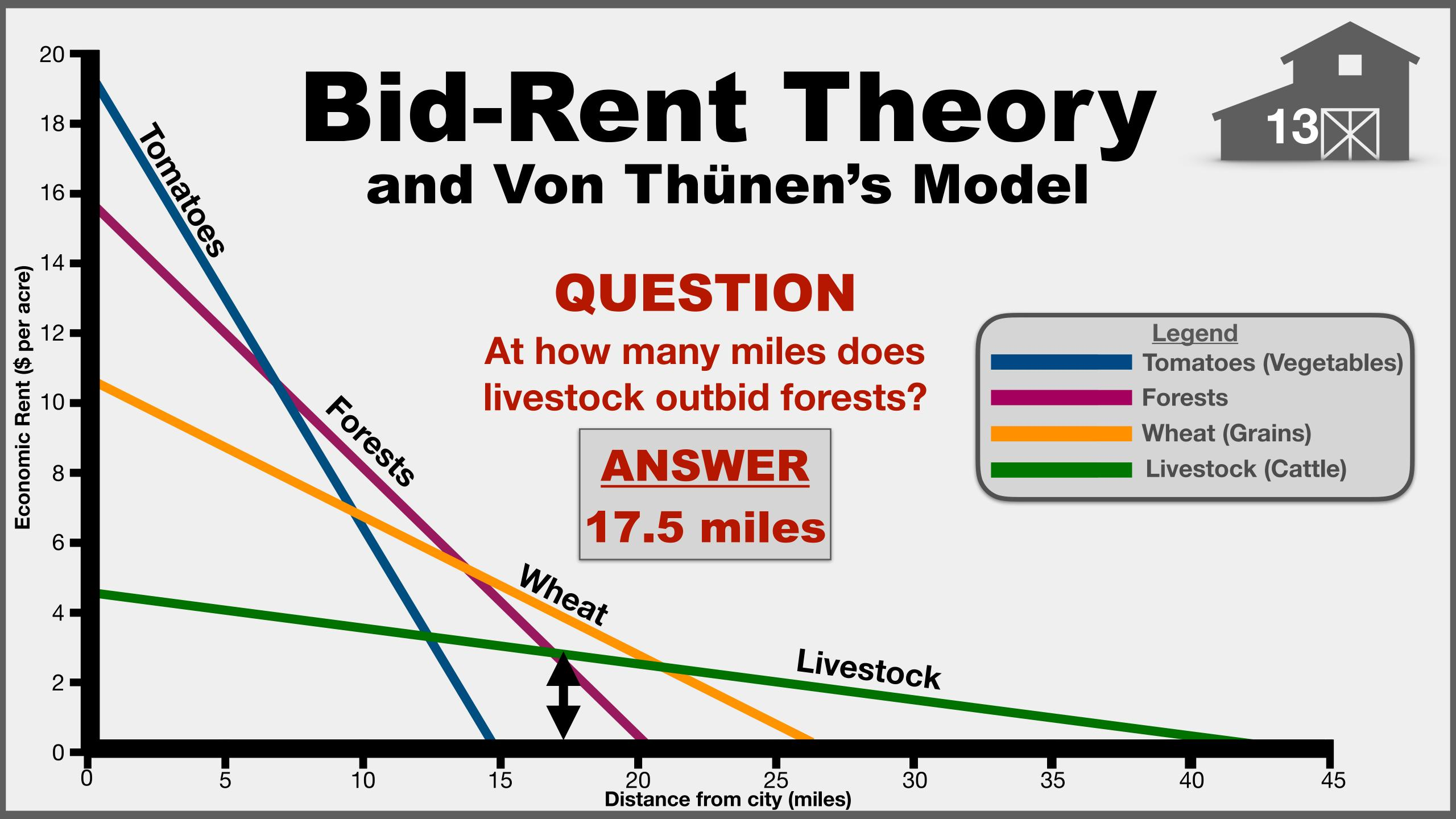


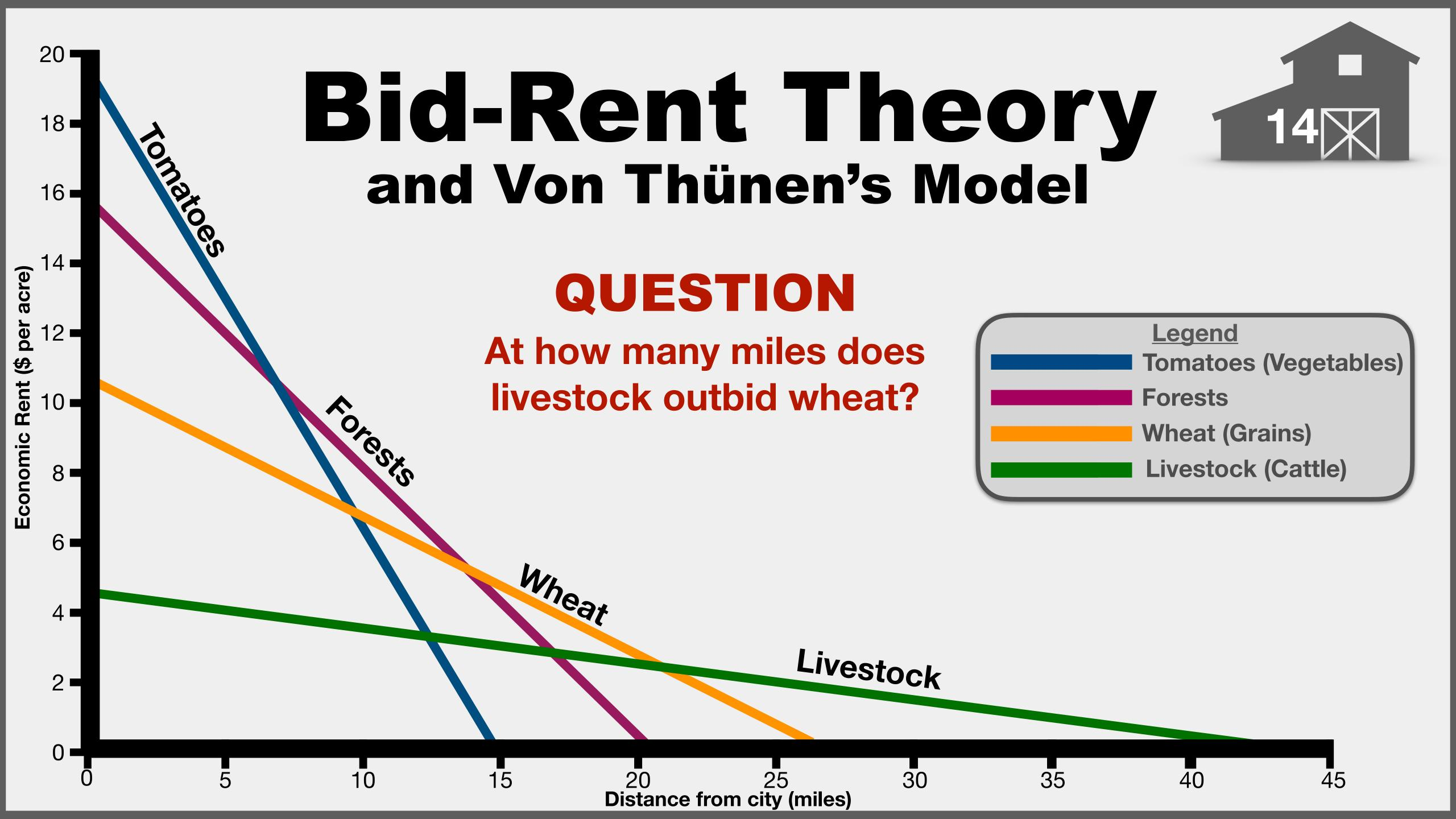


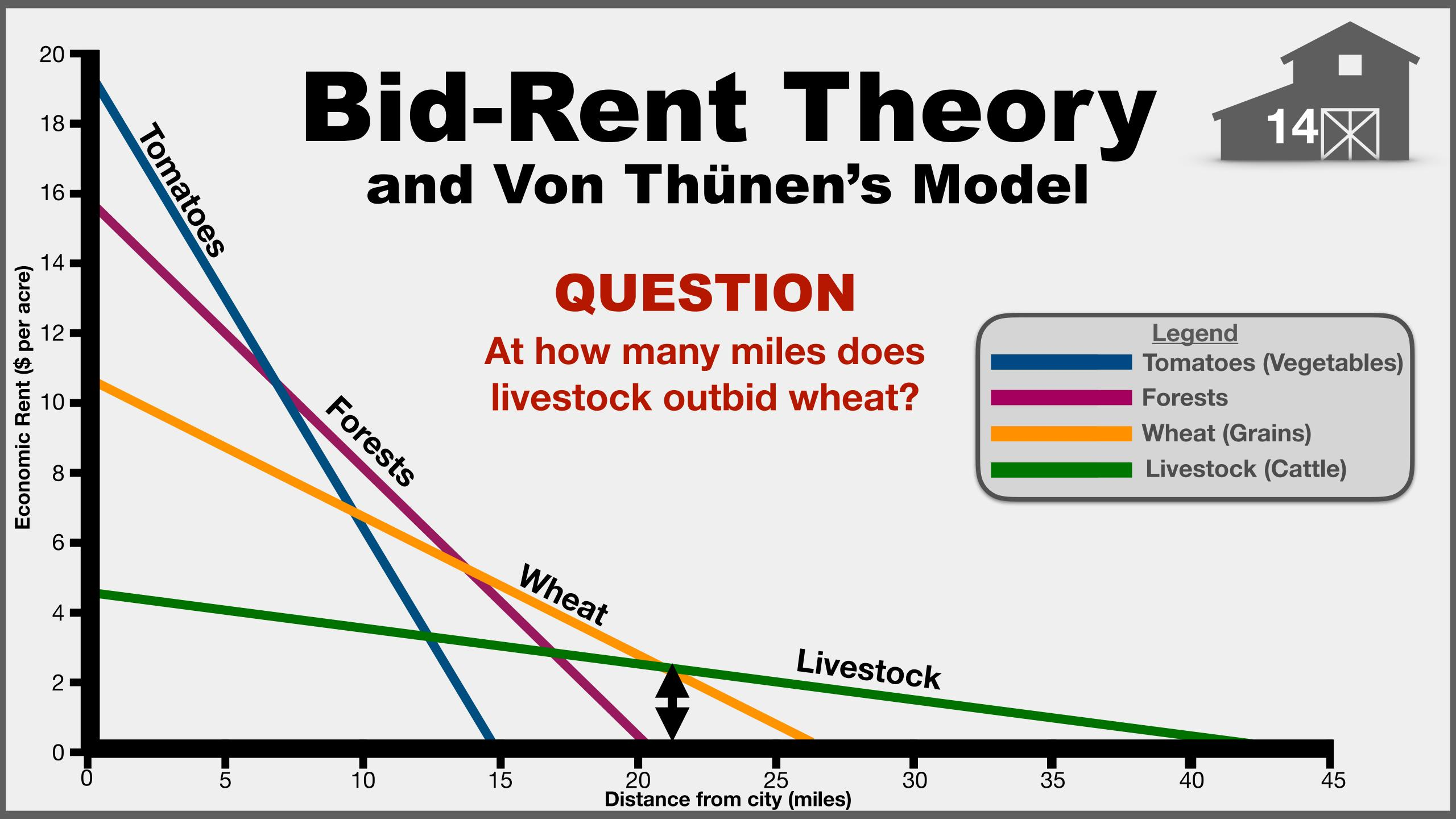


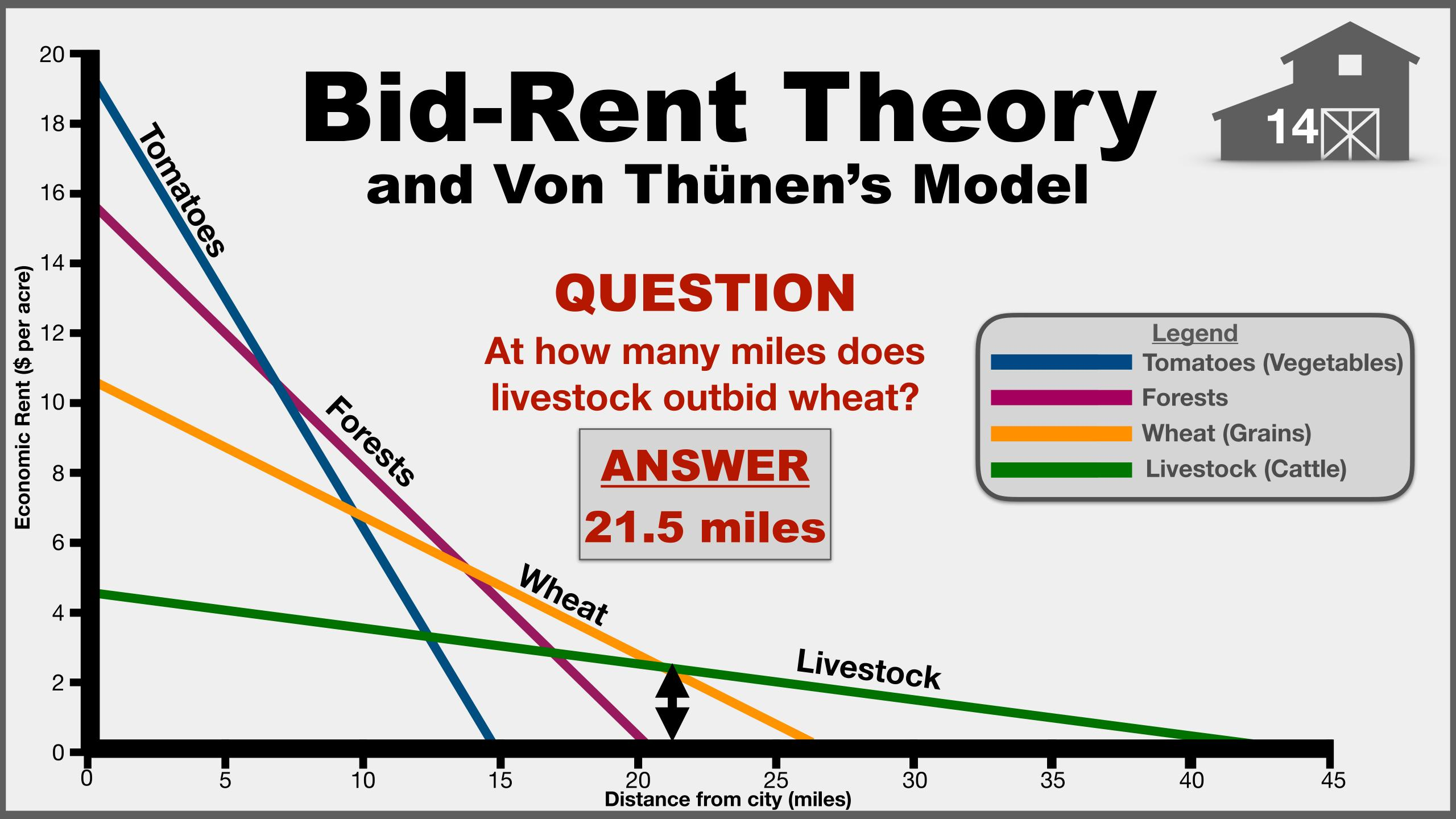


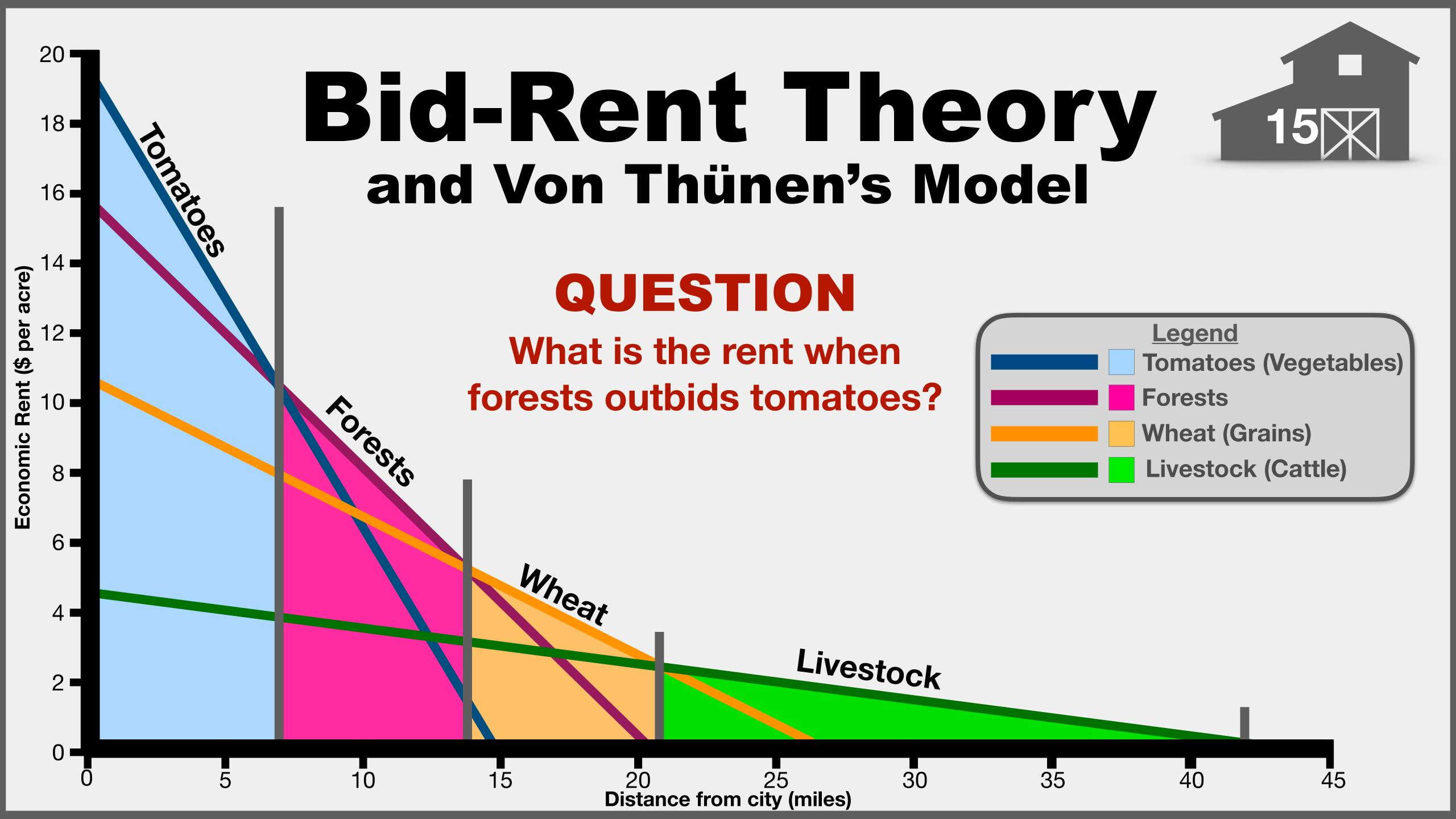


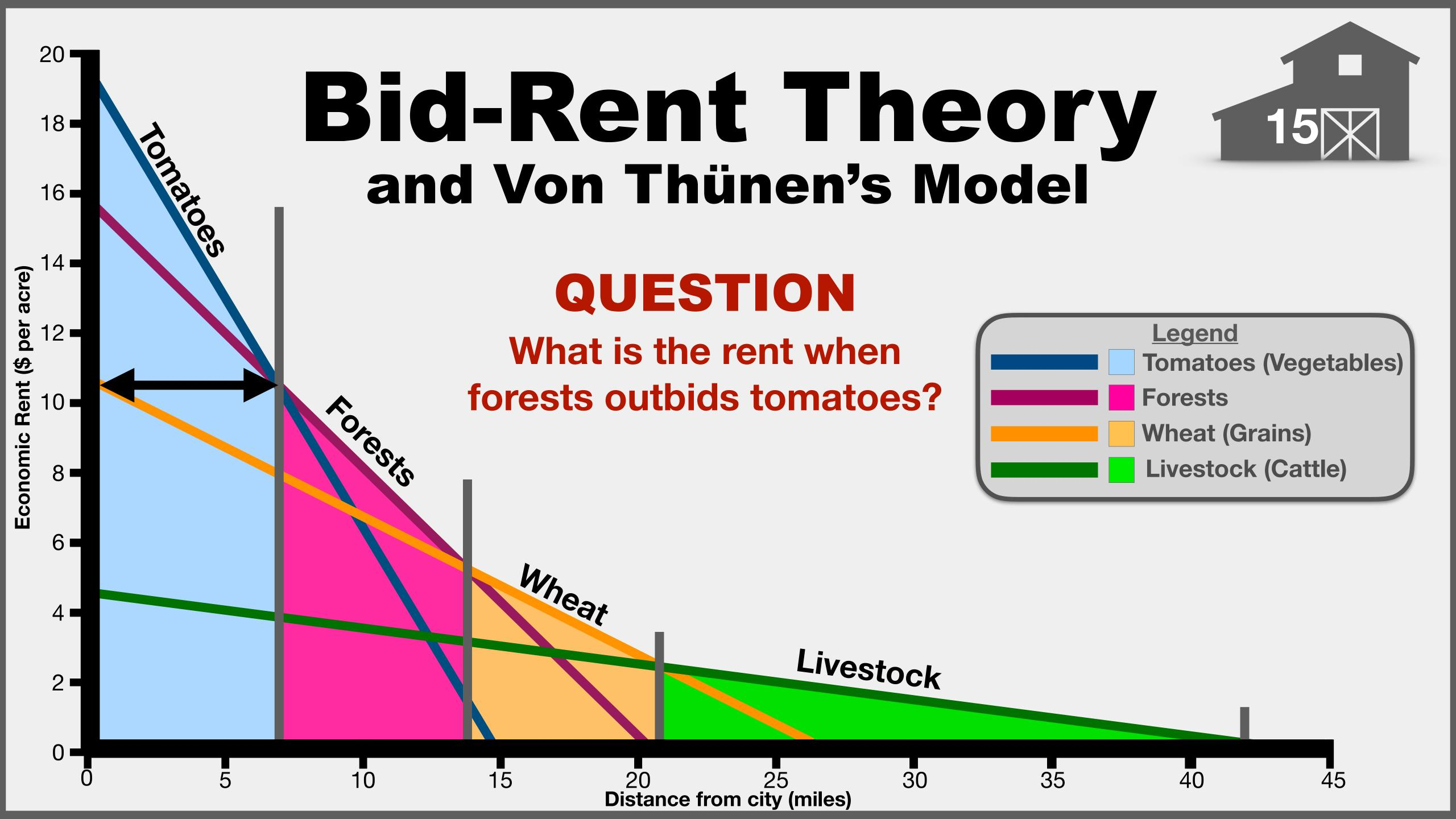


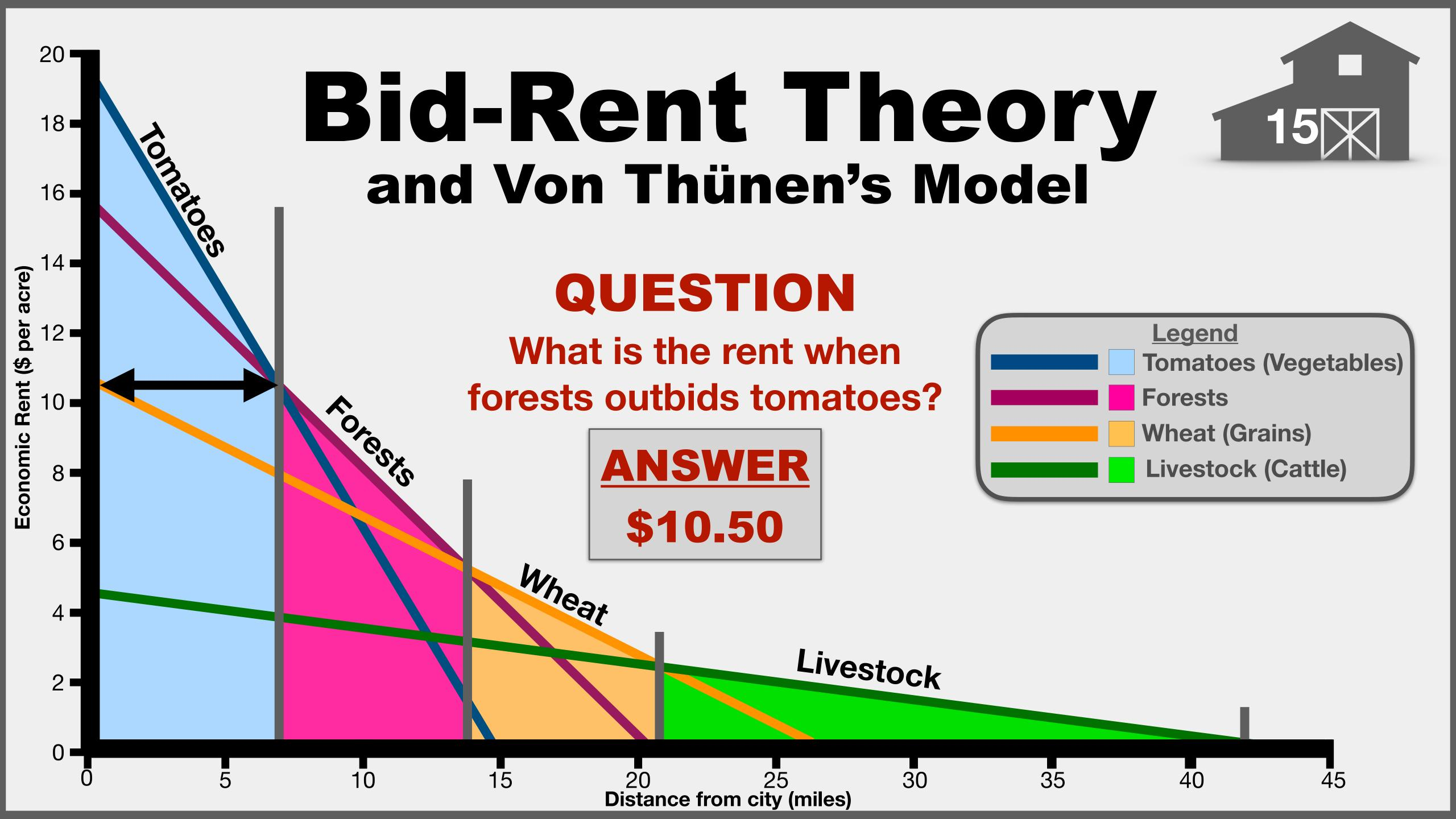


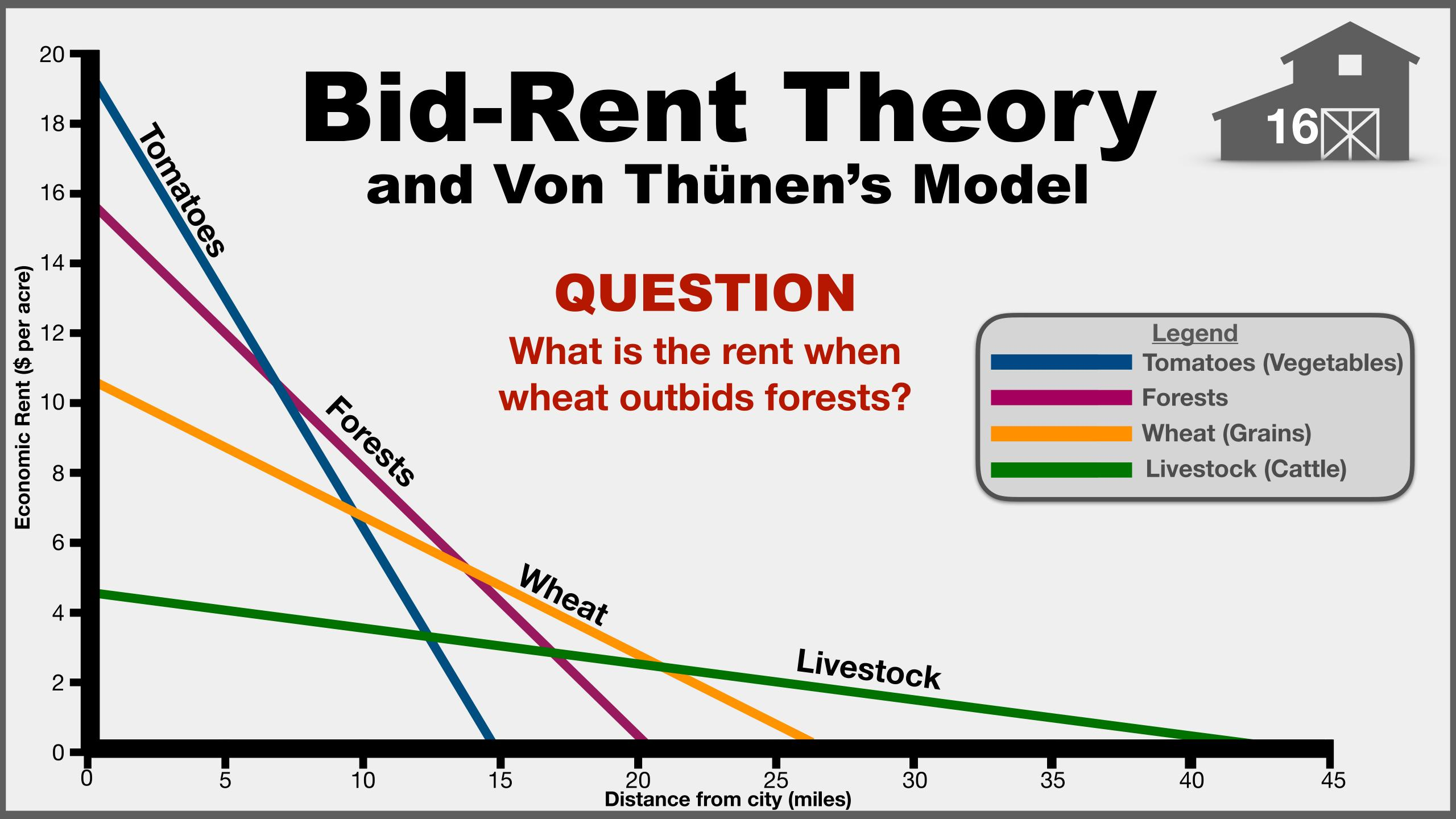


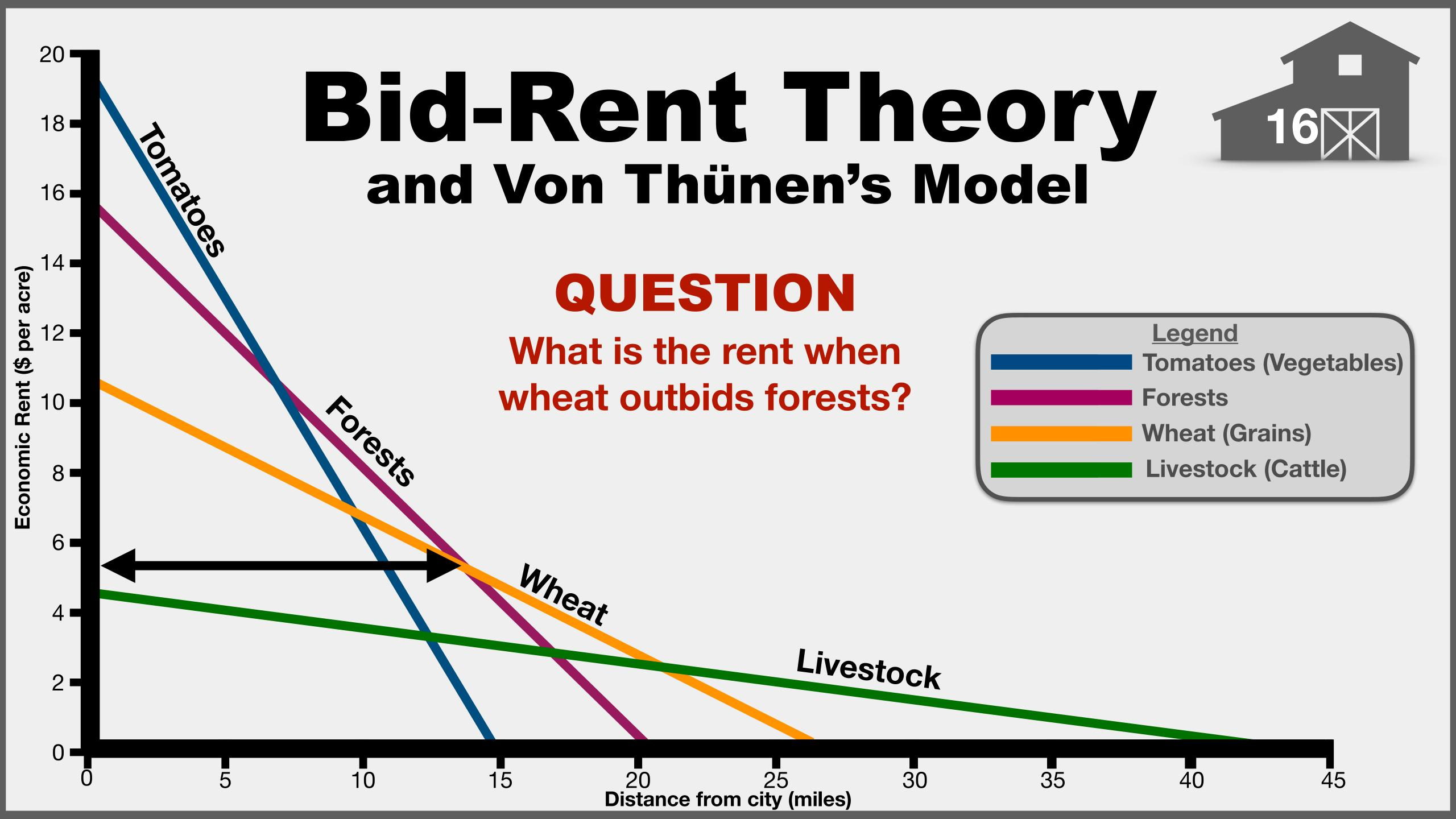


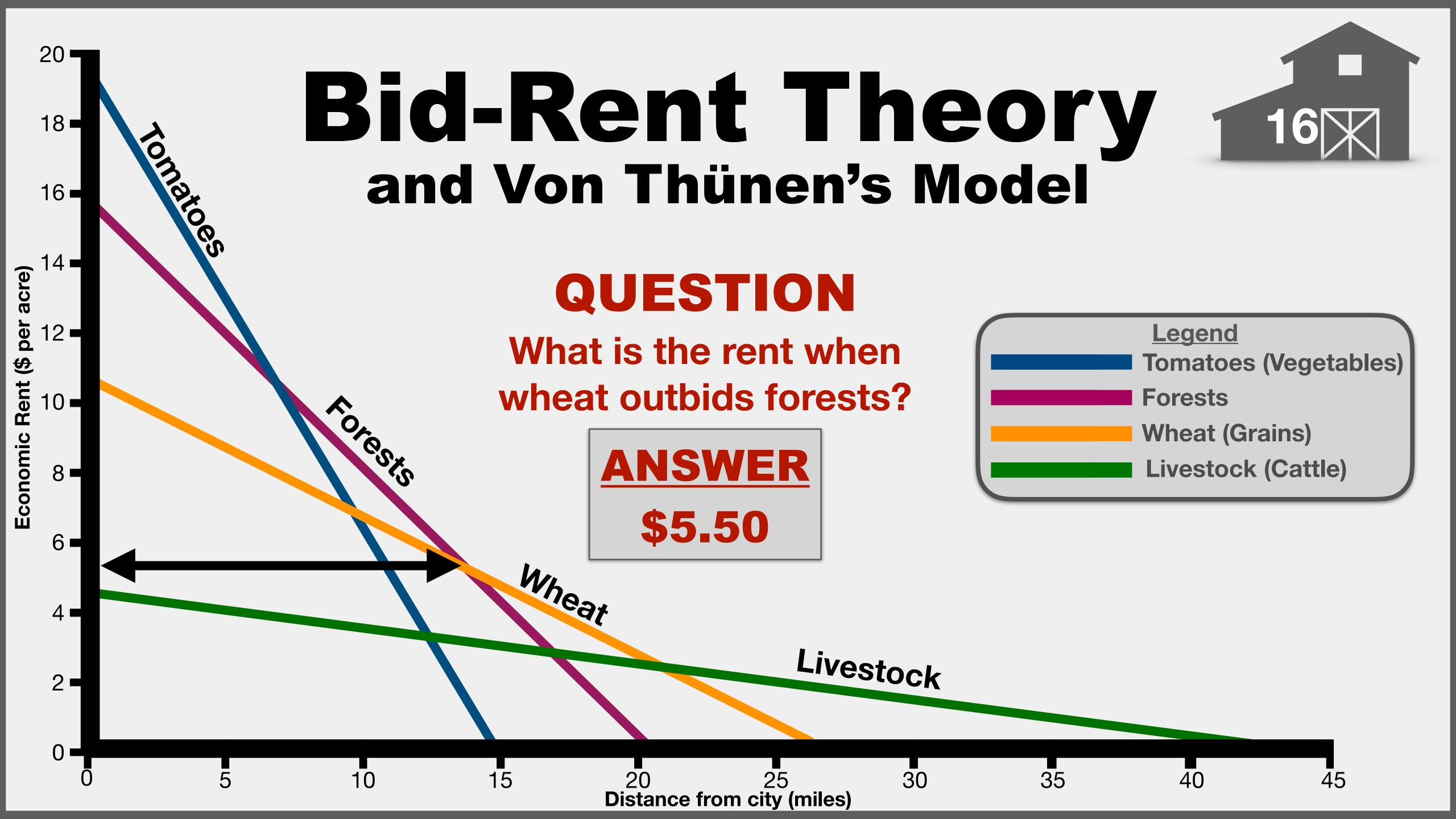


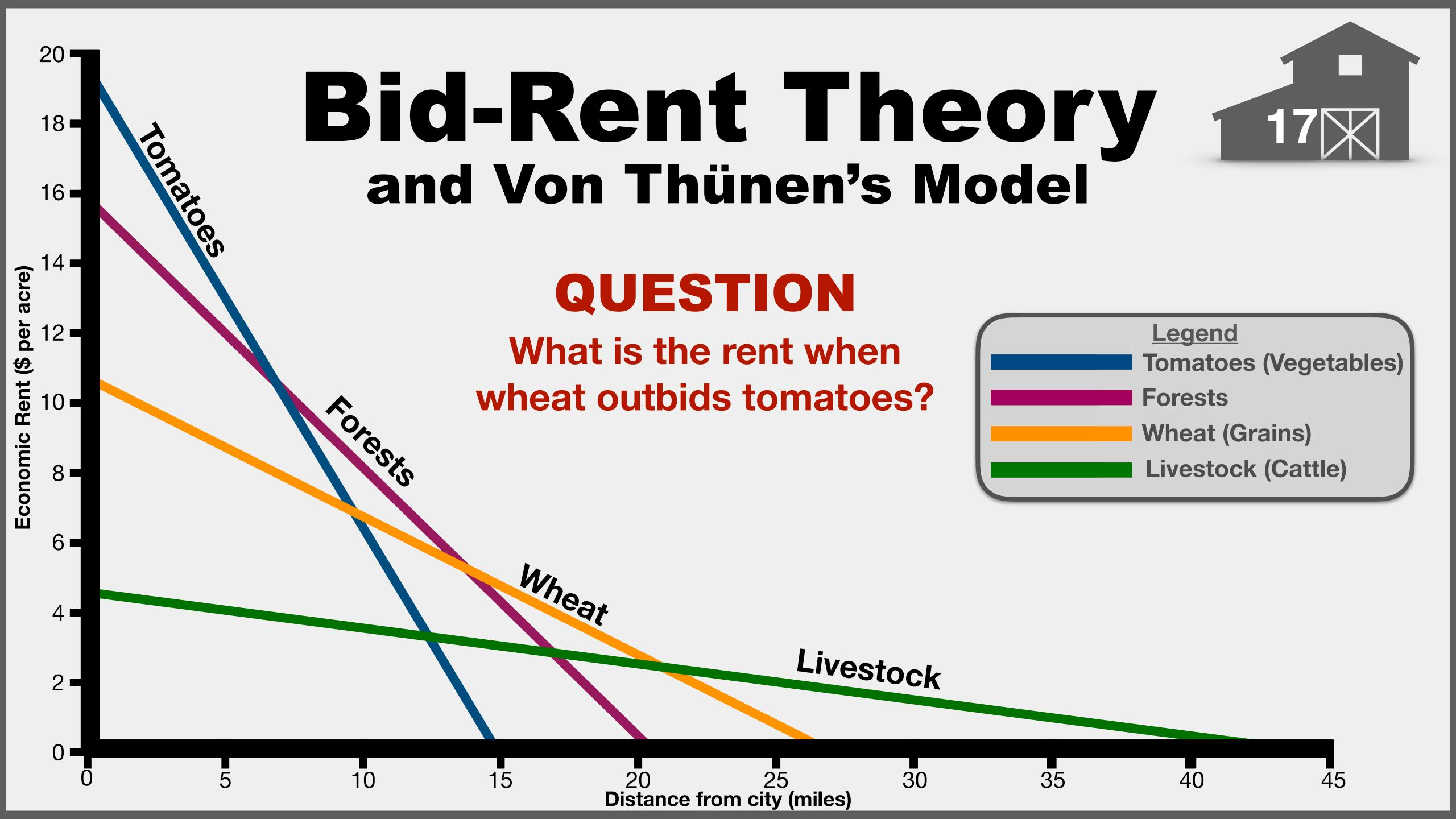


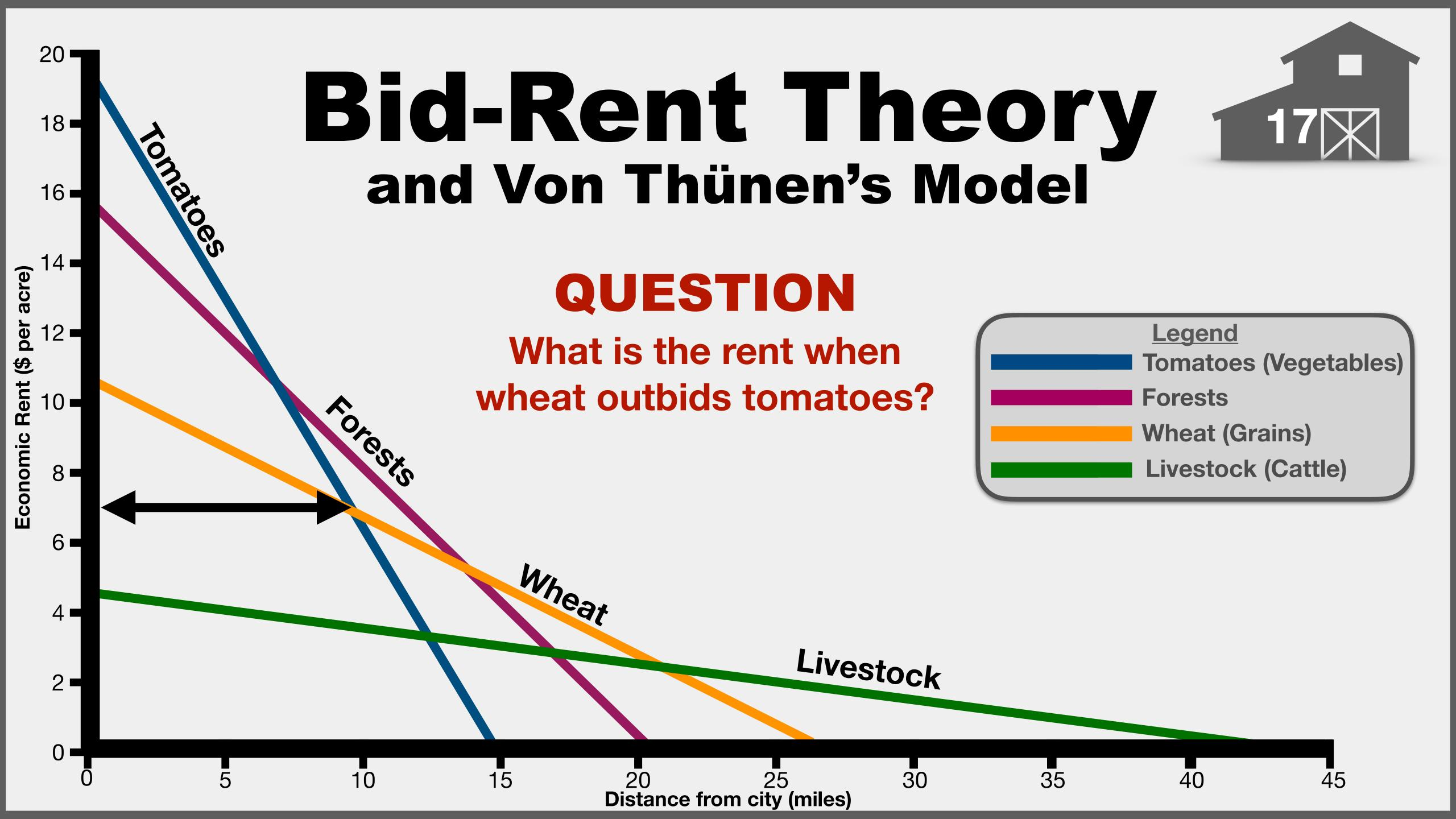


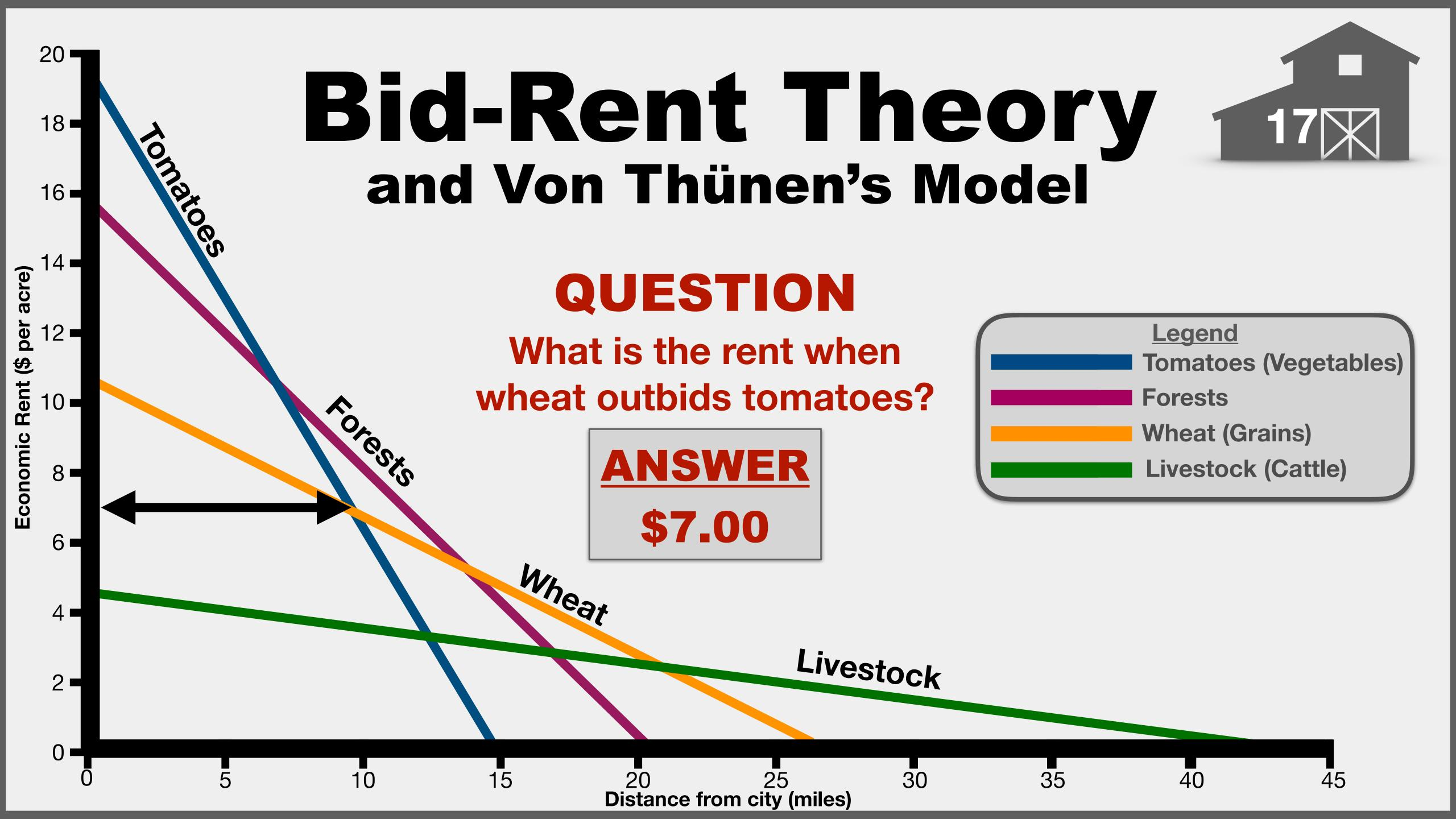


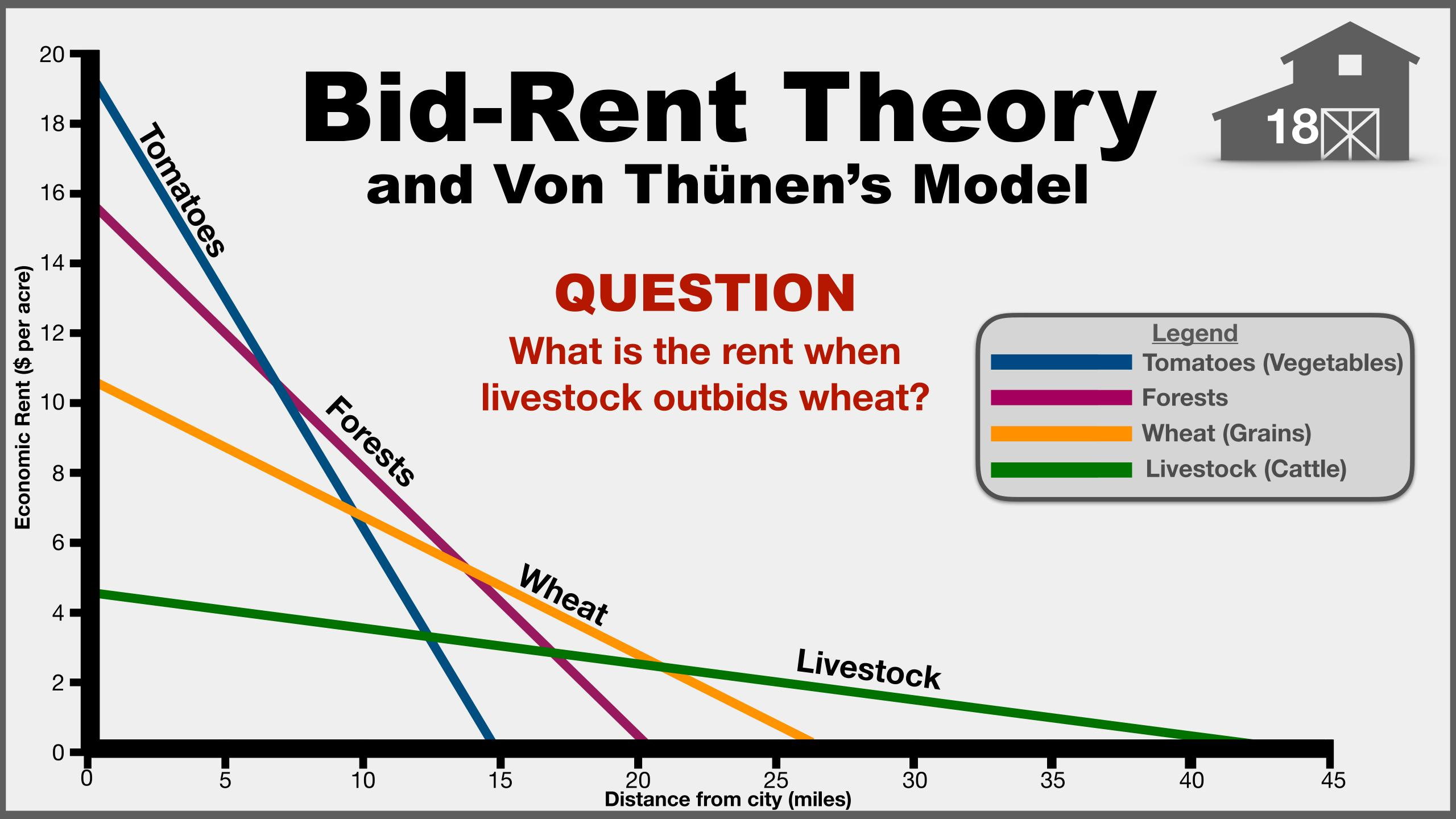


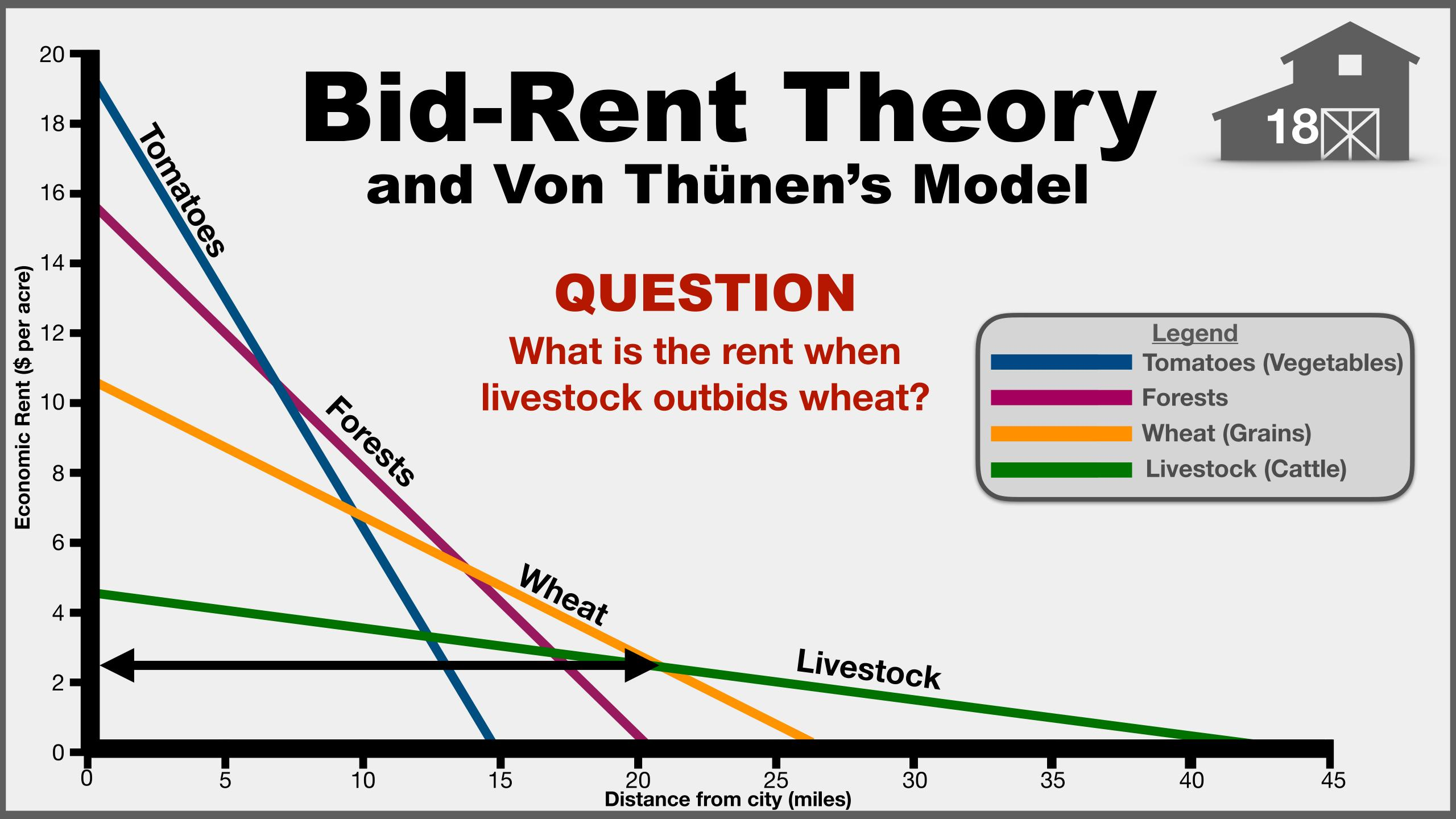


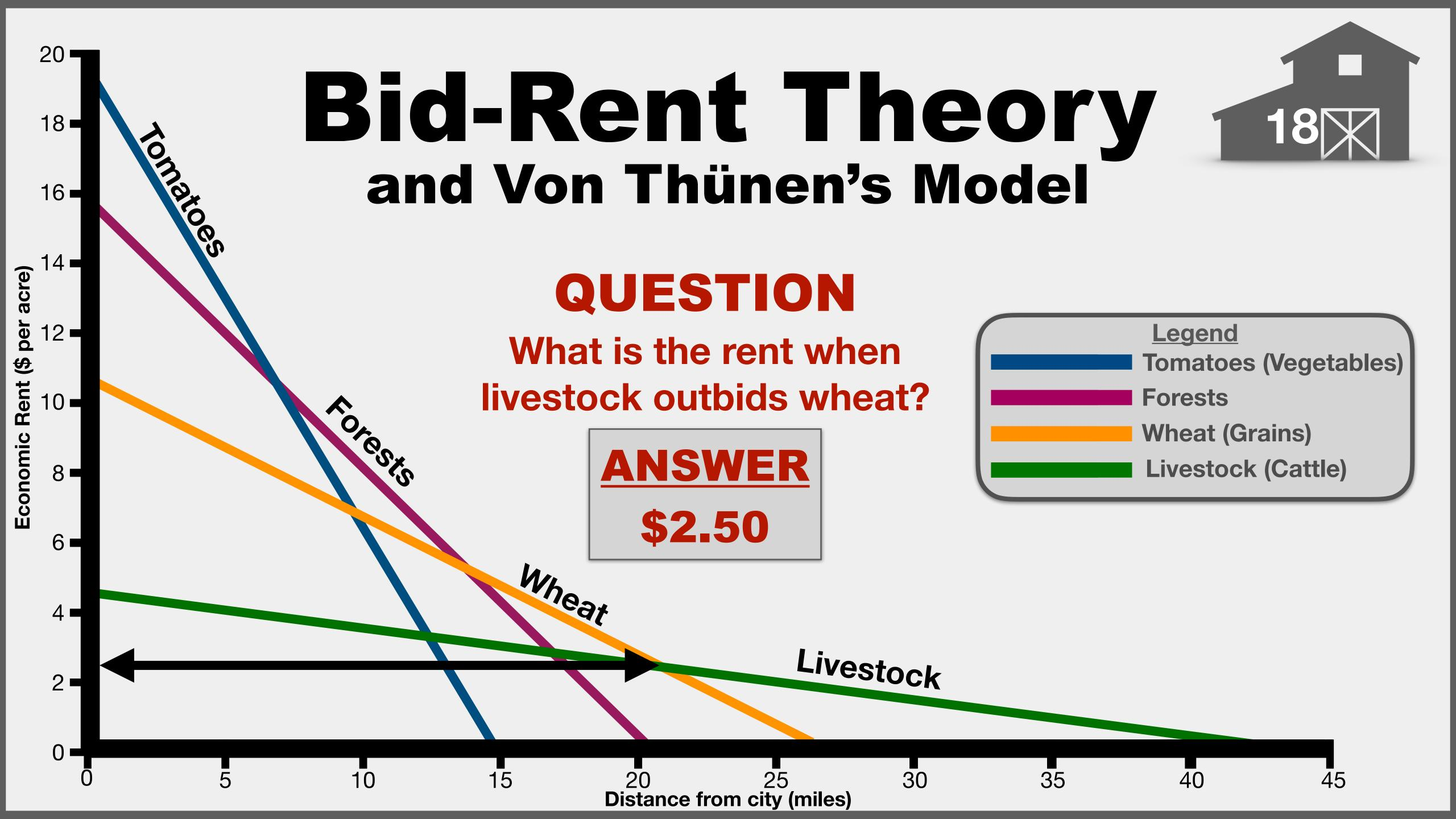


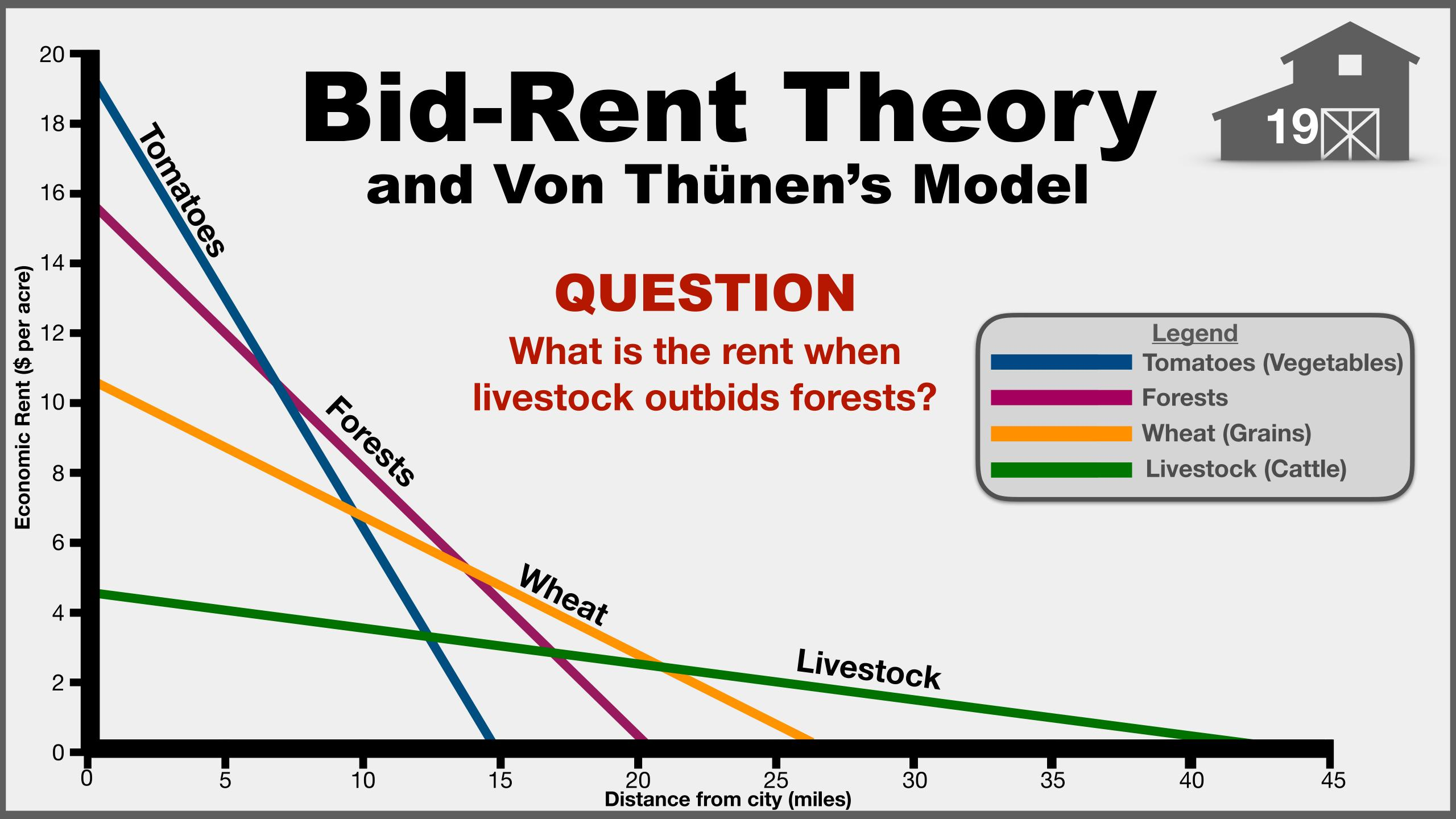


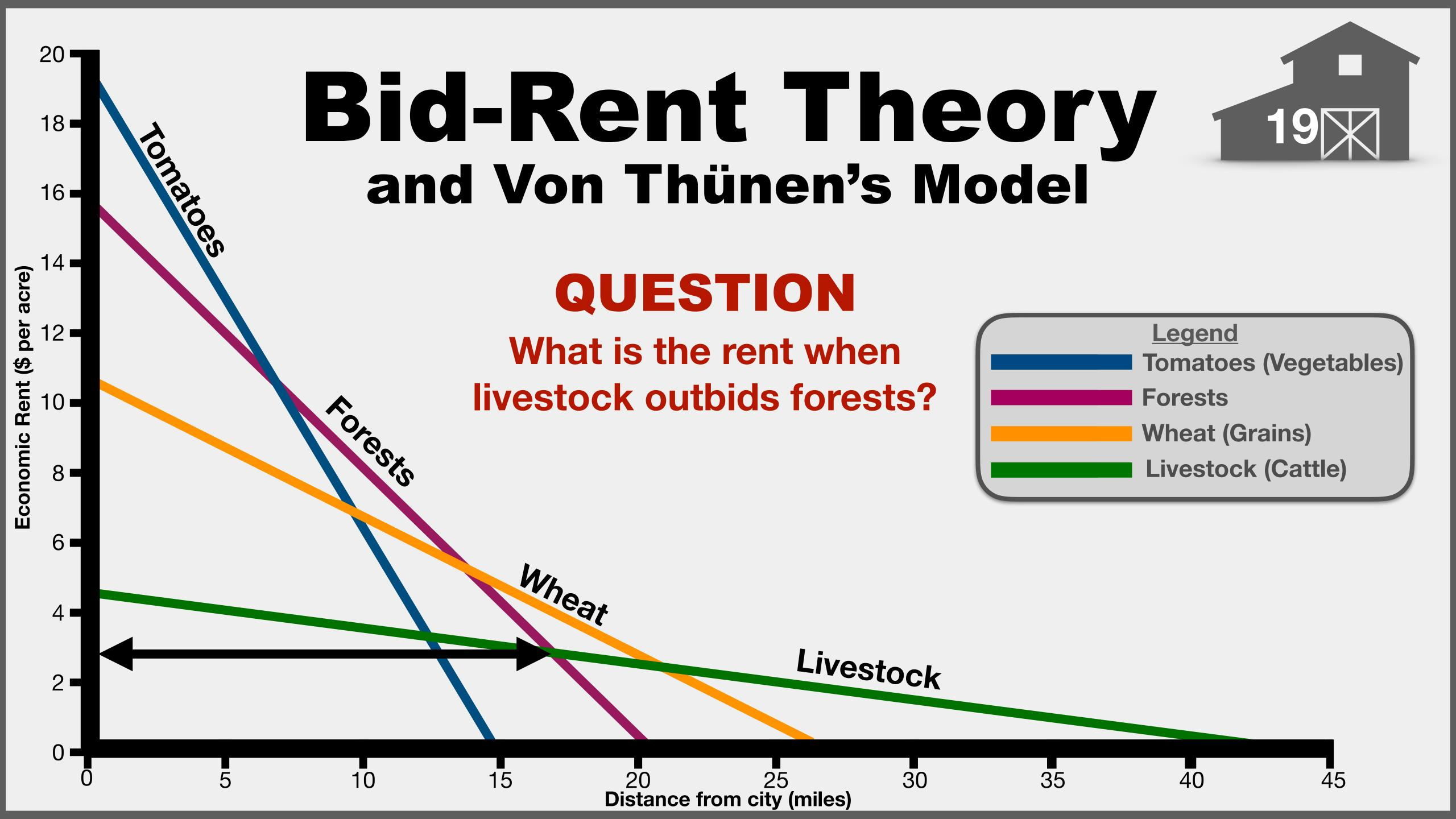


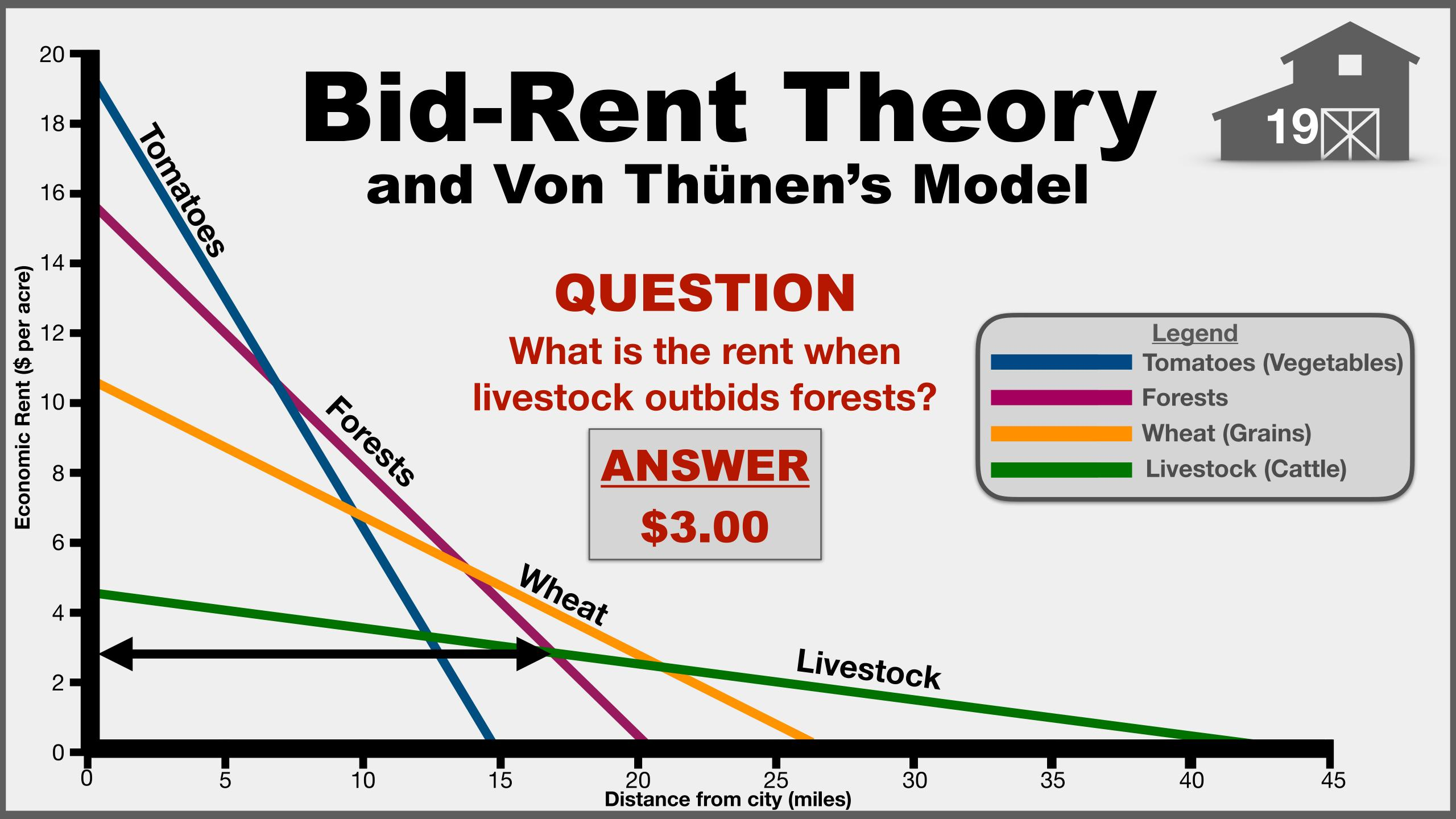


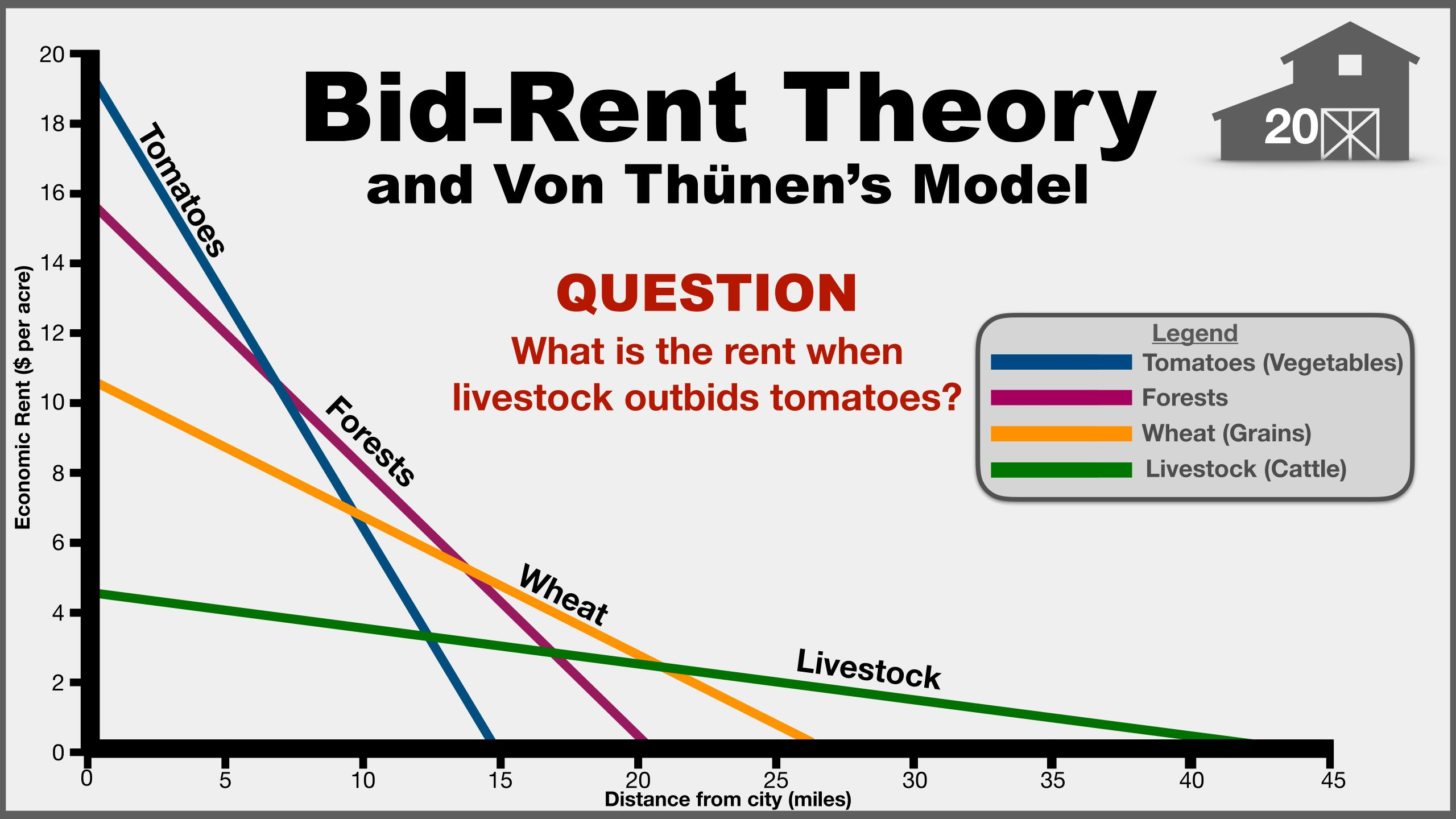


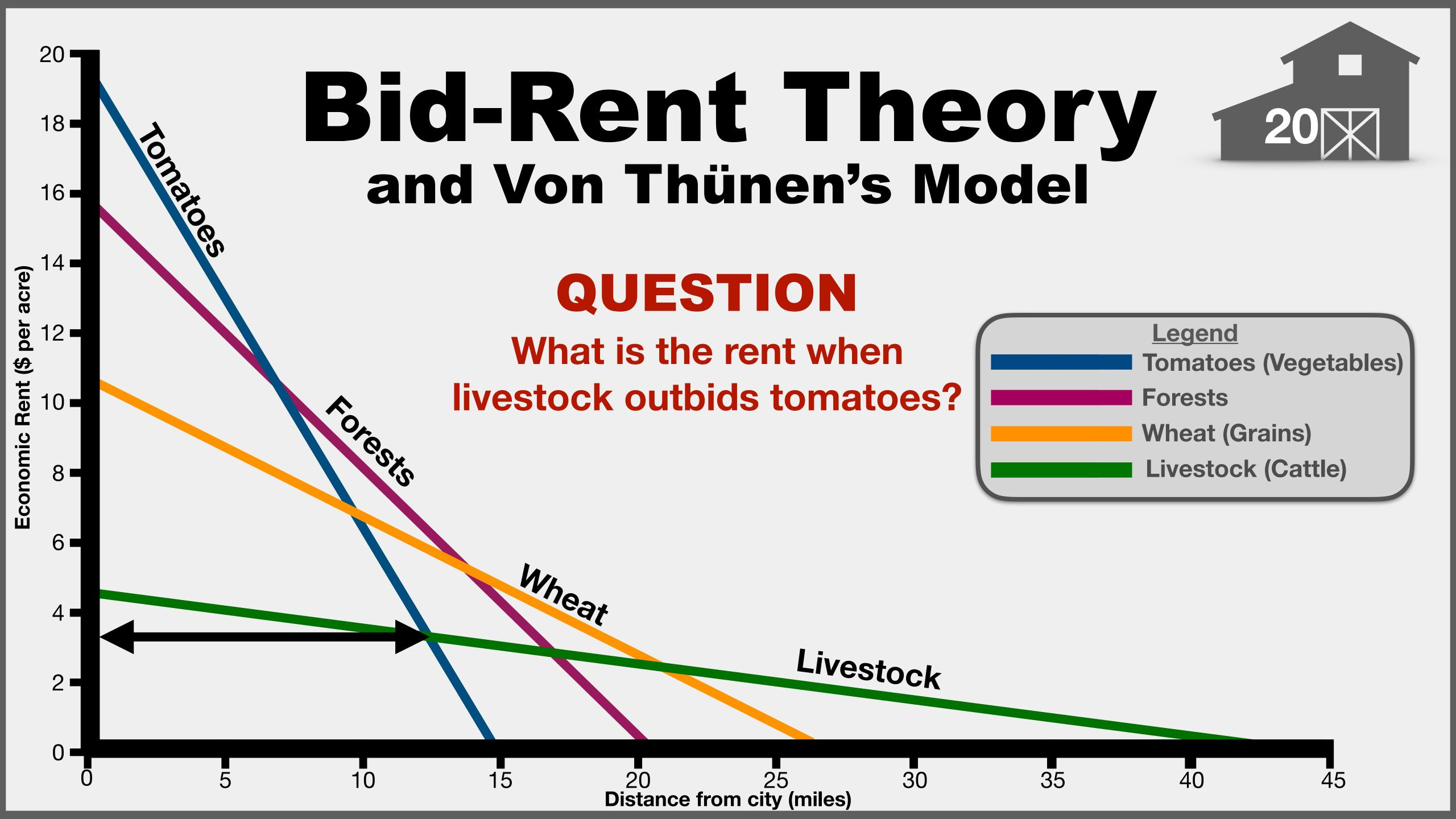


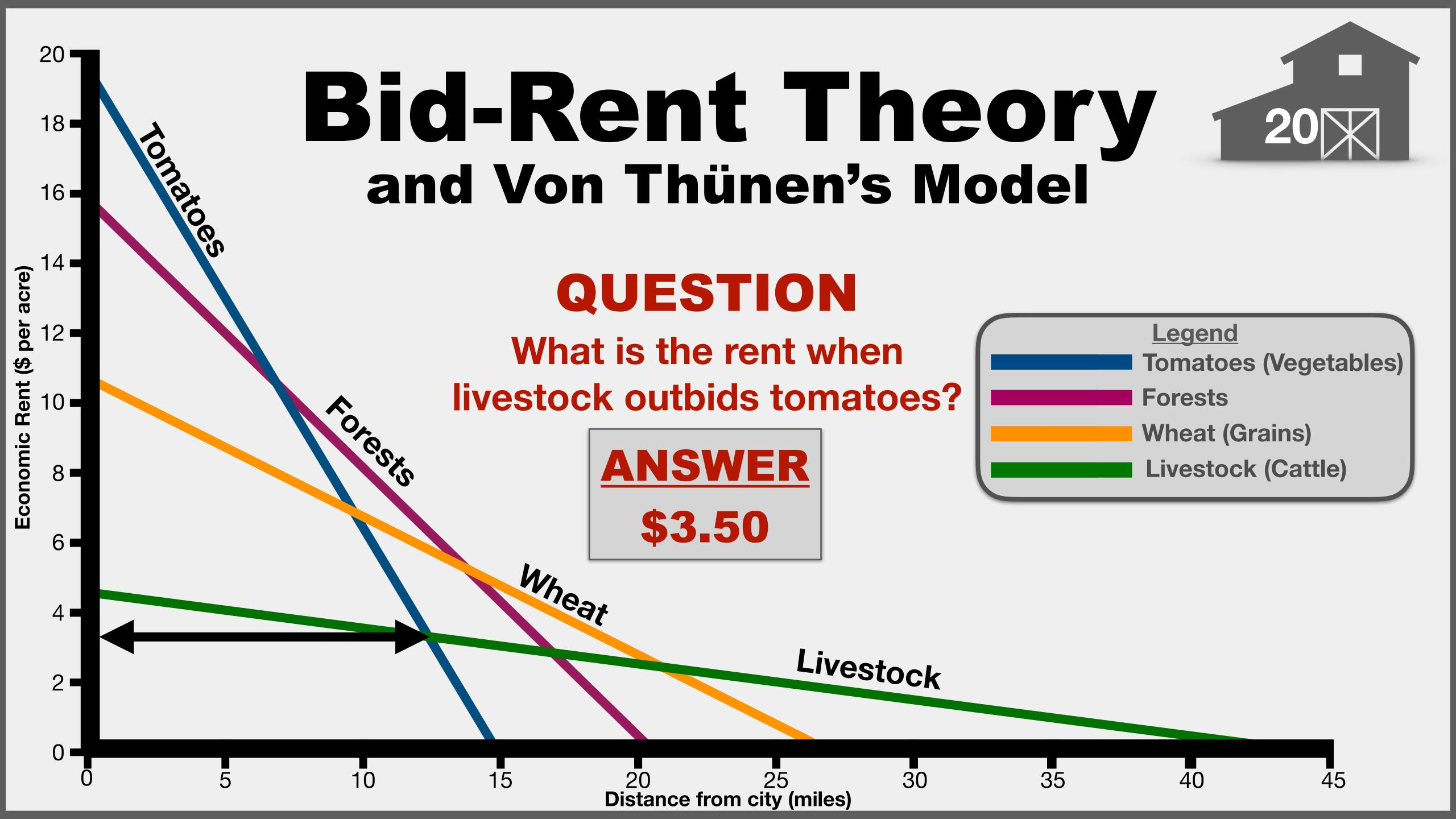


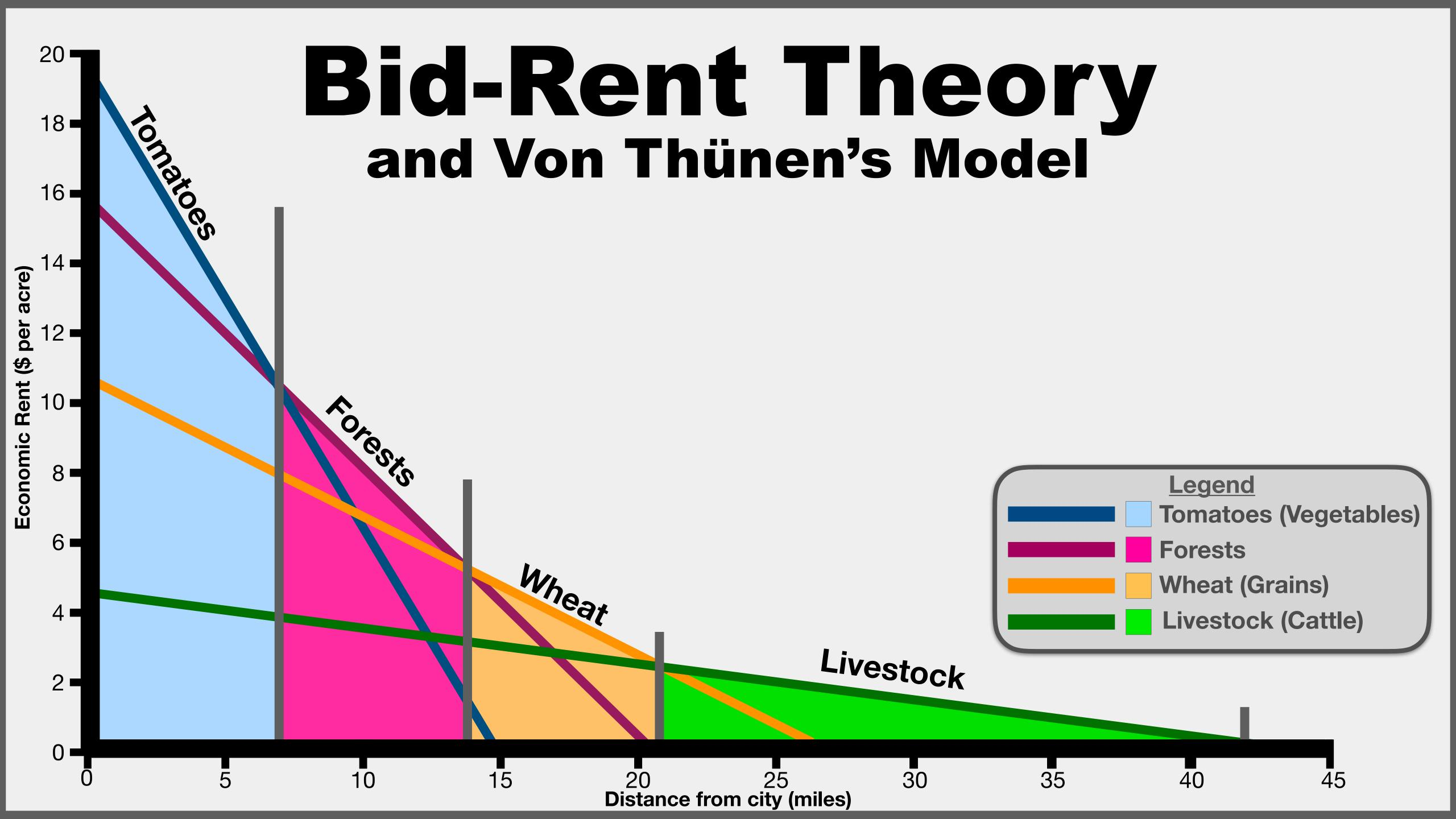


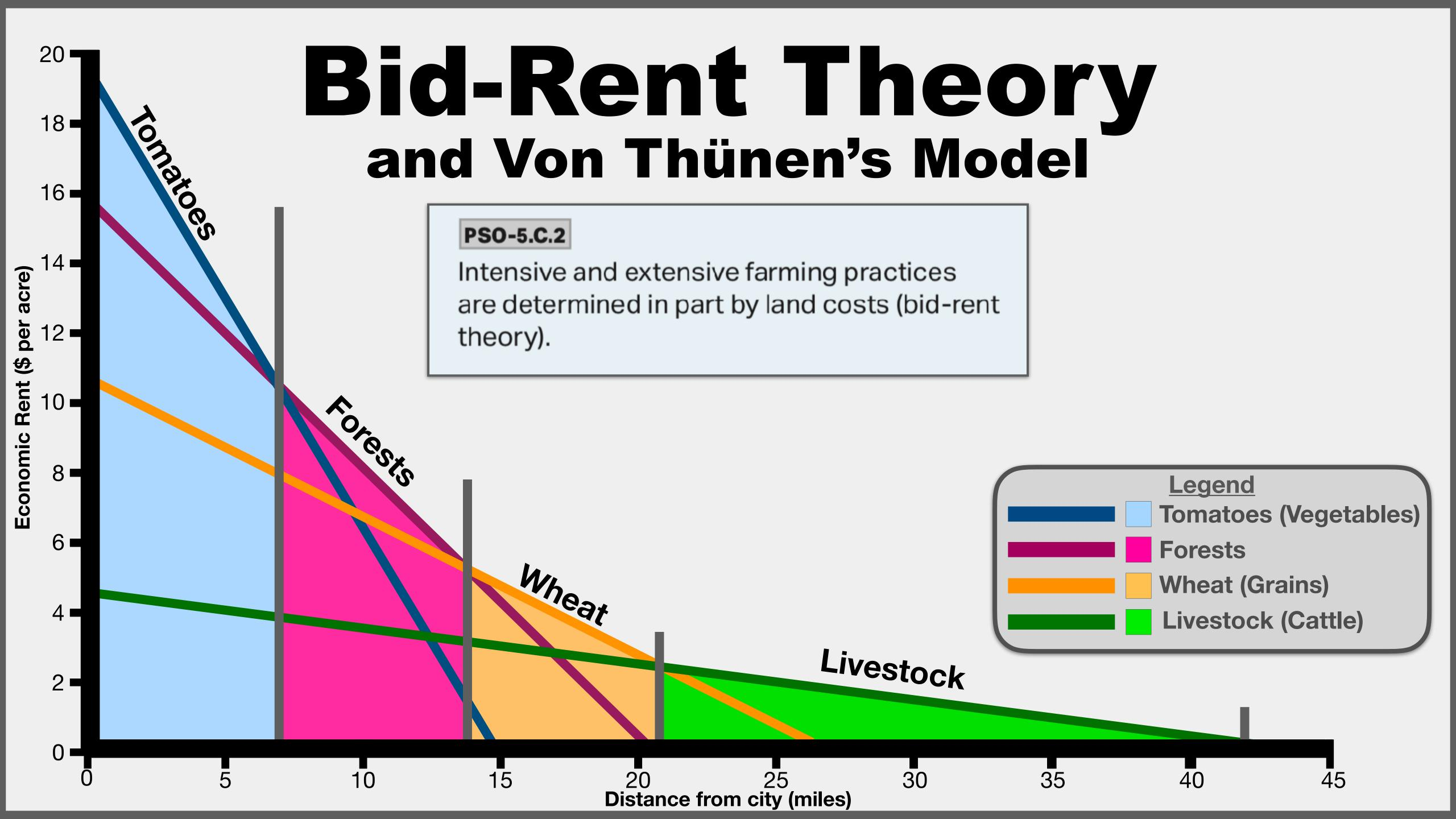


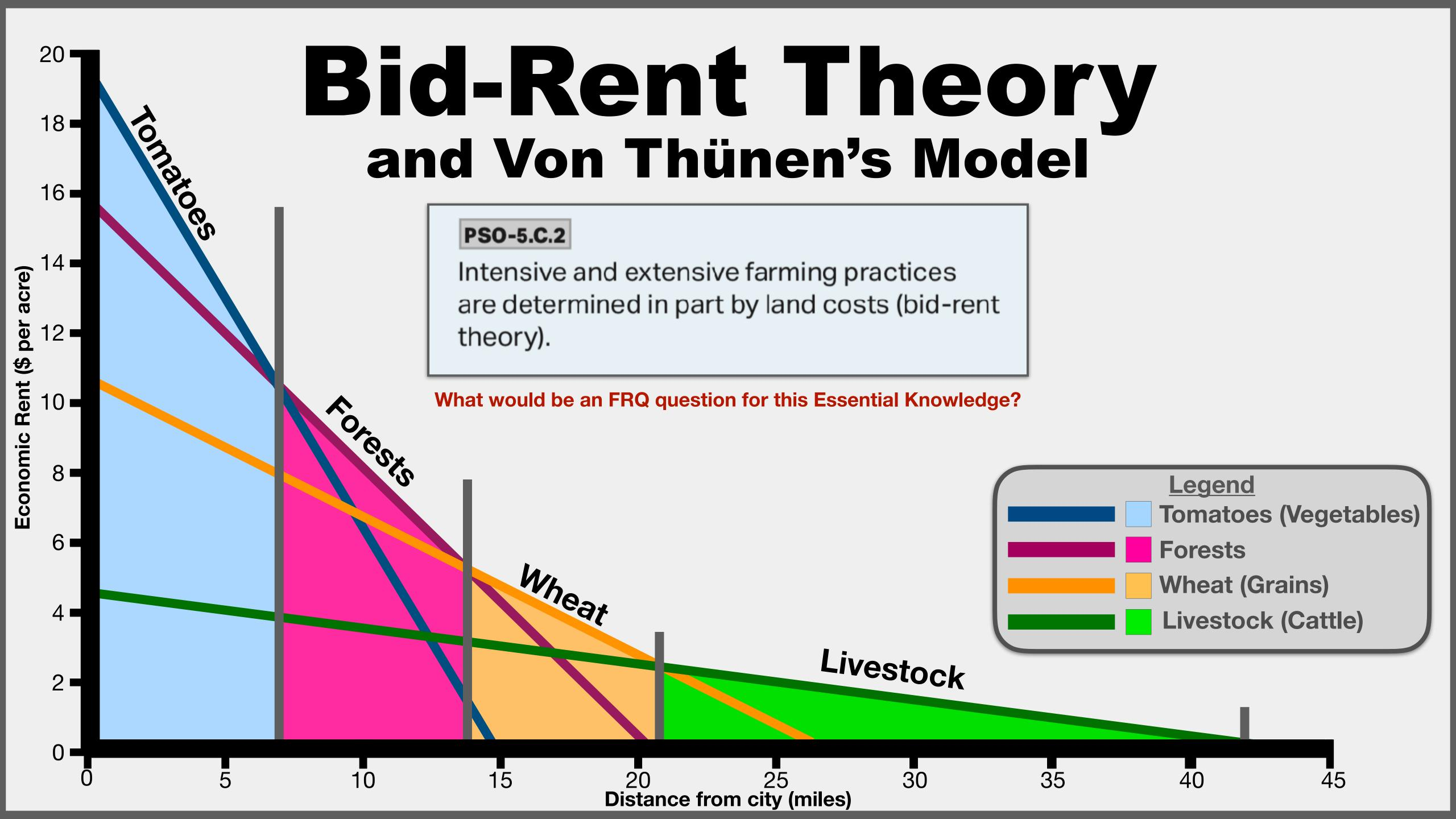


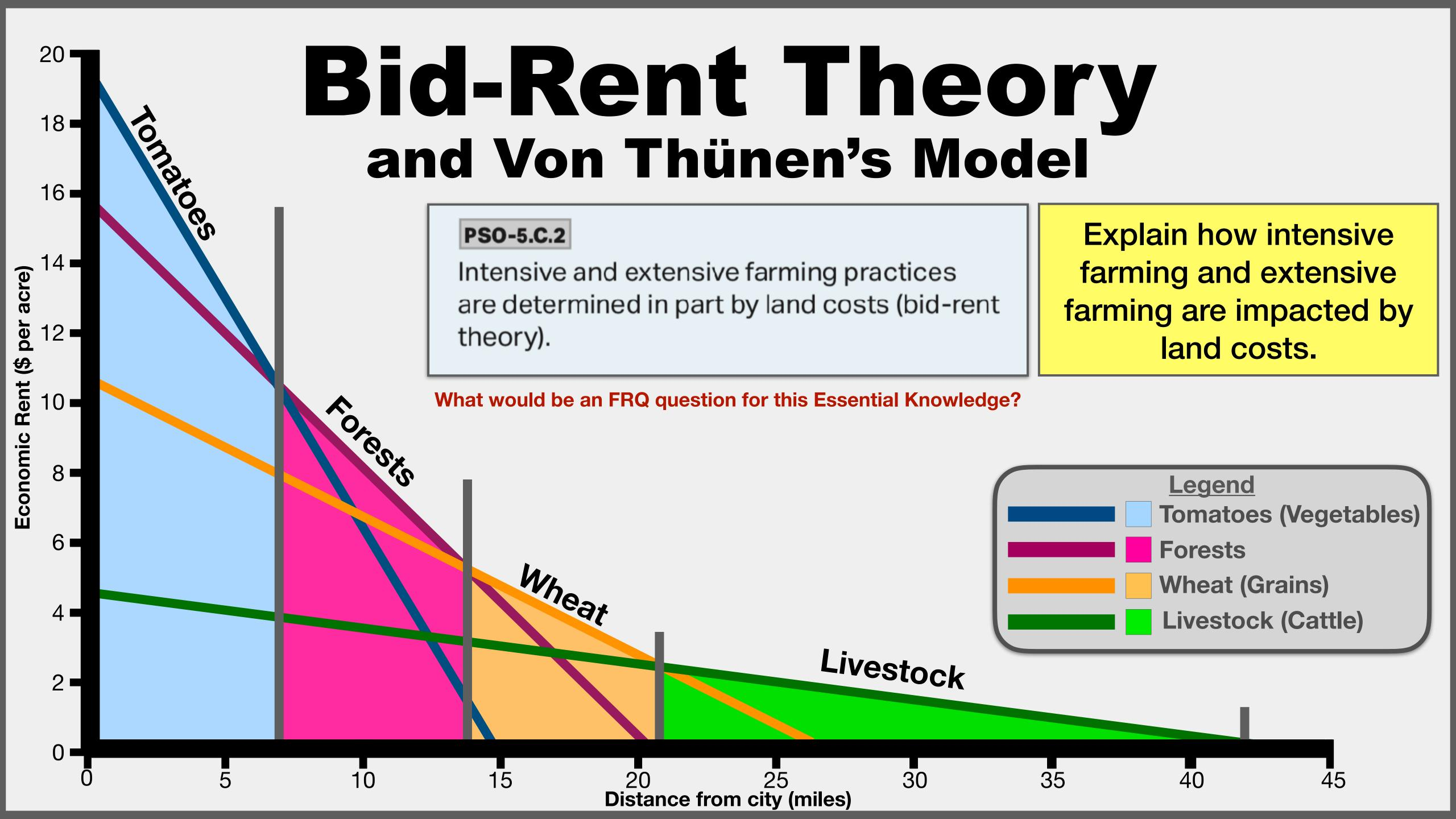


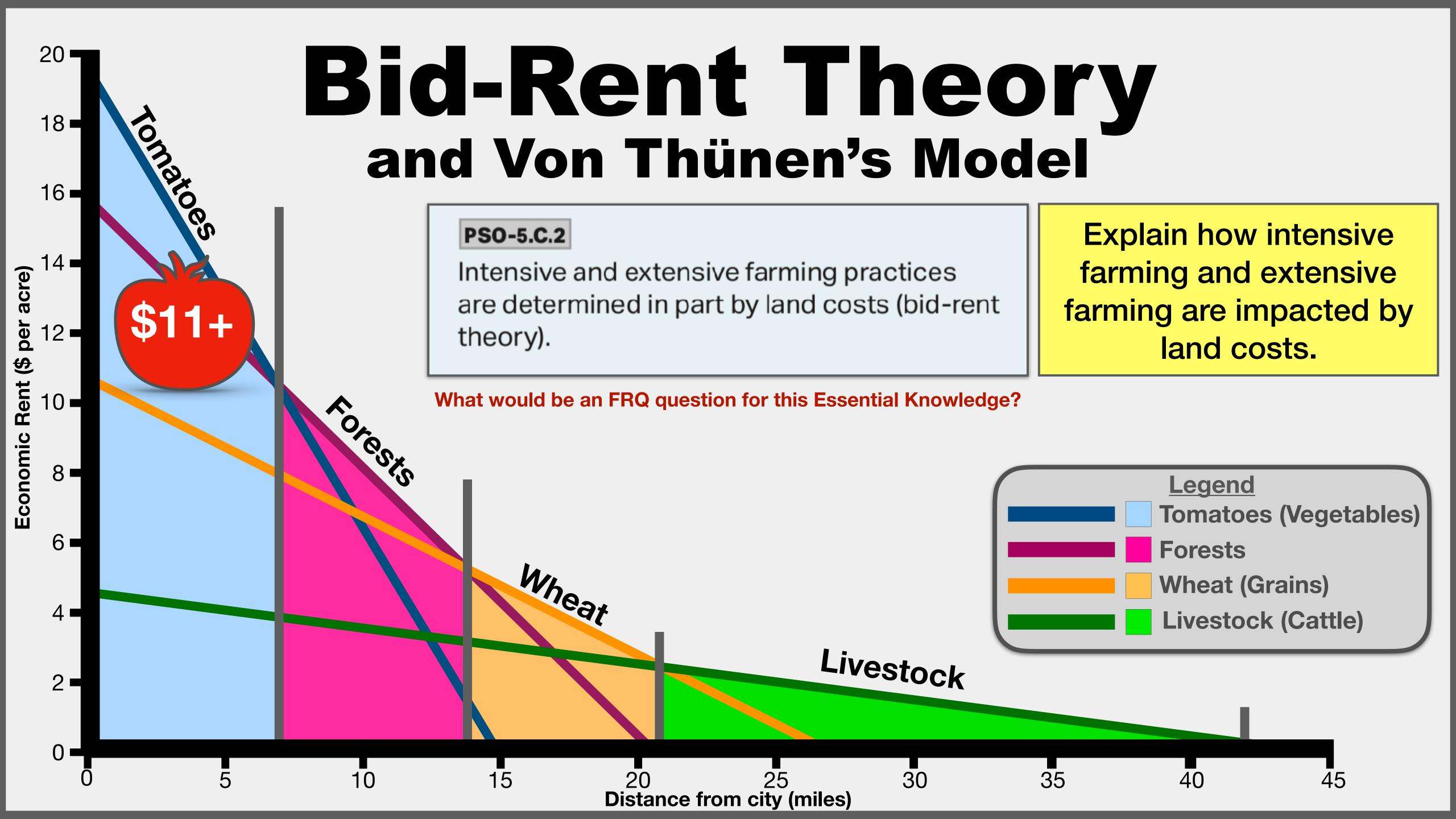


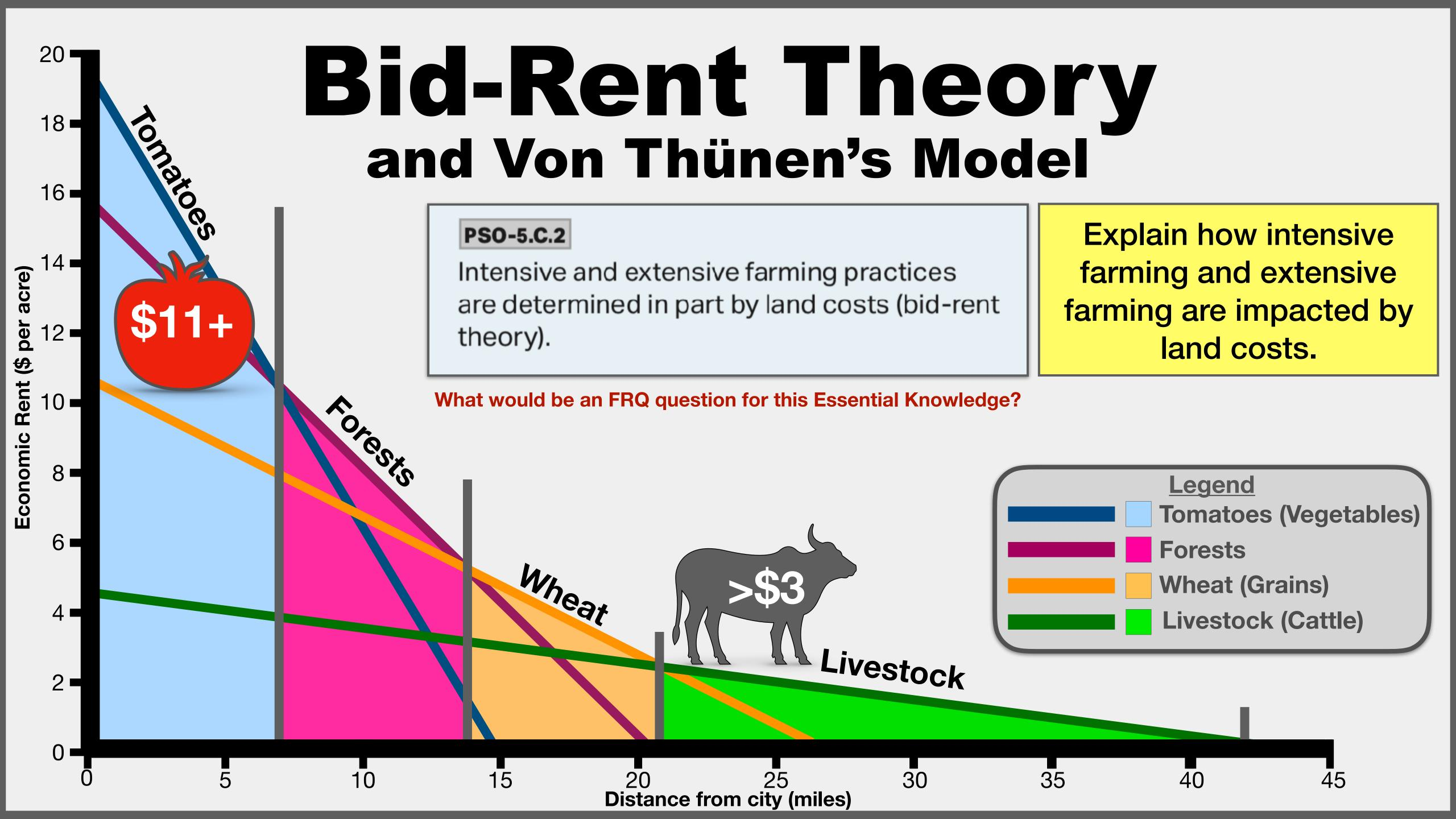


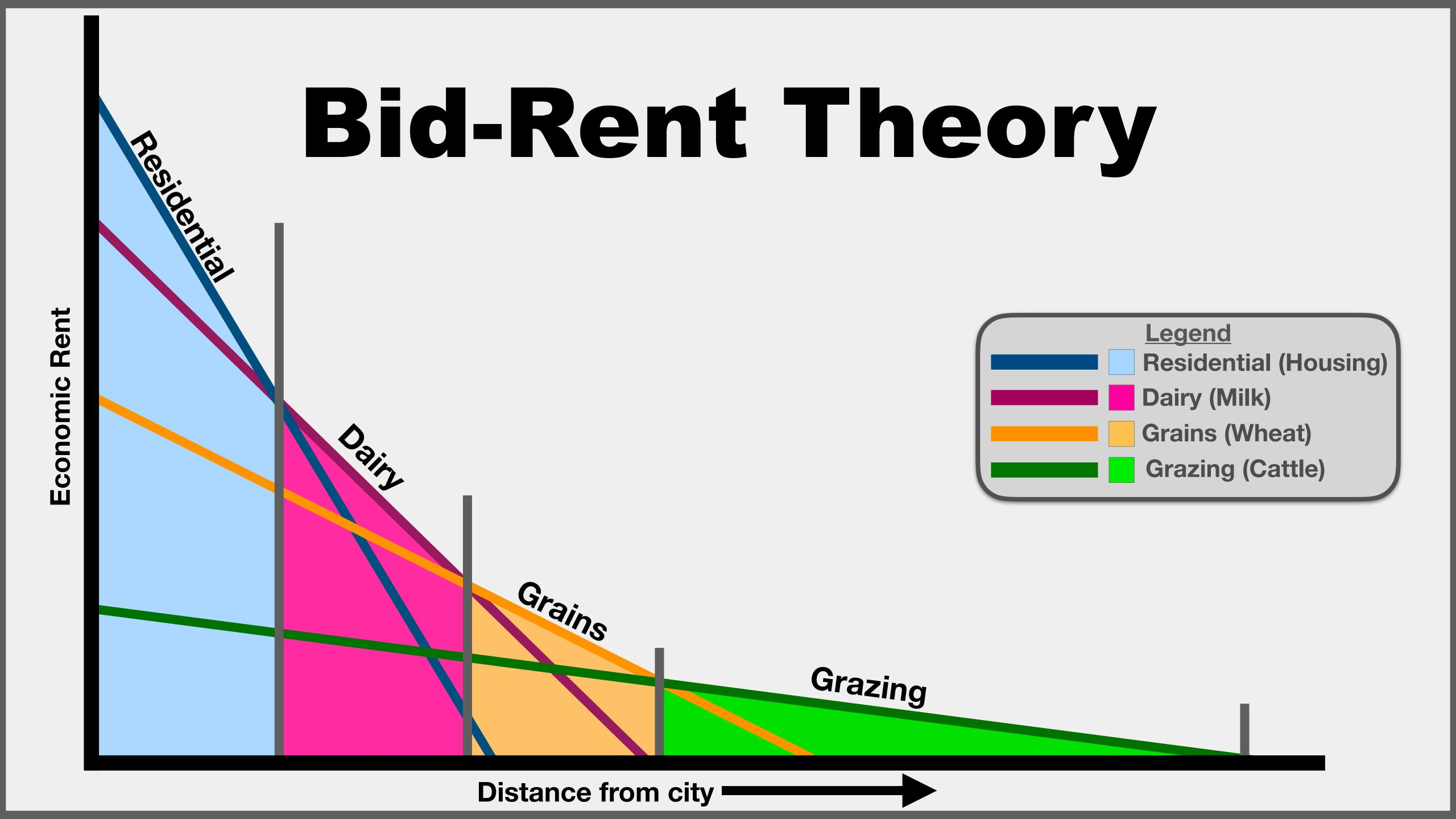












Distance from city